# CBRFC April 2017 CUWCD Briefing

1pm April 11, 2017 Ashley Nielson Senior Hydrologist

# Today's Presentation

#### • March Weather

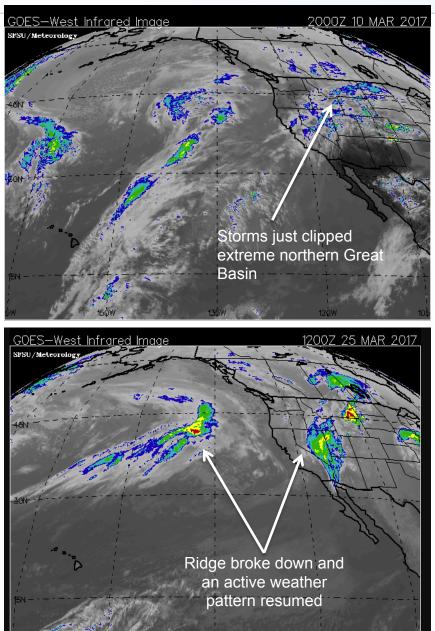
Warm month Melting snow, record flows, & saturated soils

• Snowpack conditions: Low and mid elevation (<8500) snowmelt

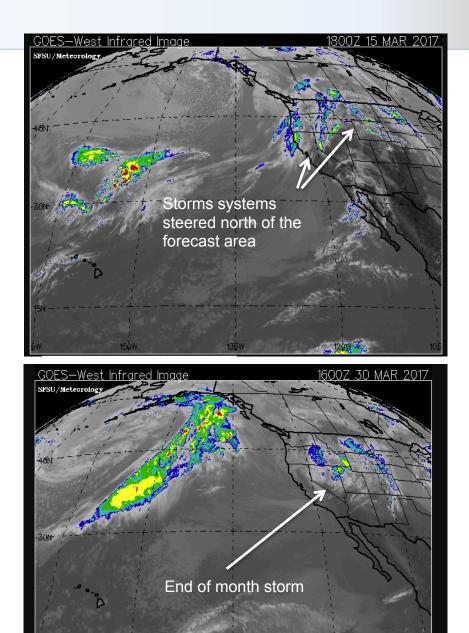
Significant snow remains at higher elevation areas

- April 2017 Water Supply Forecast Overview Some runoff was pushed into March Forecast trends over the last month
- April forecasts-How good are they?
- Peak Flow Forecasts
- Upcoming Weather

## March Weather

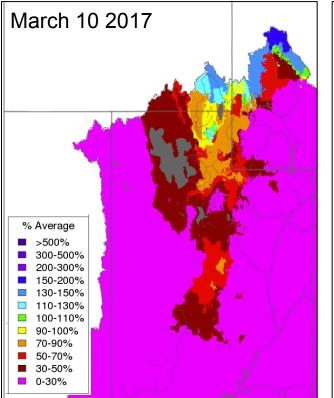


San Francisco State University Satellite Image Archive

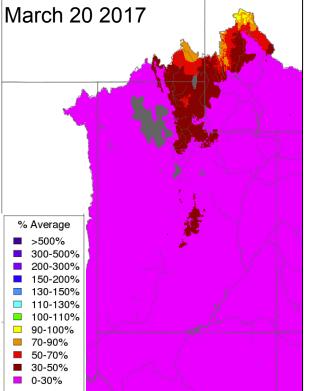


### March Weather: Precipitation distribution over the month

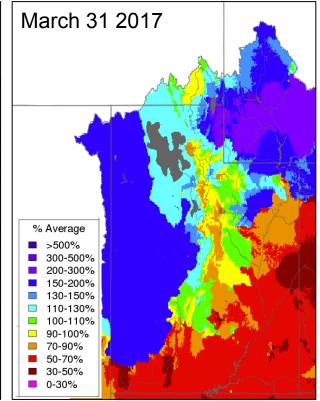
Storms clipped only the extreme northern part of the area during early March



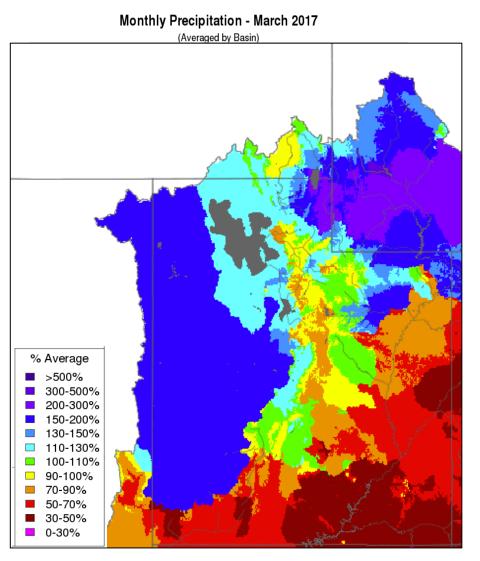
Extended period of dry conditions throughout the area during the middle part of the month

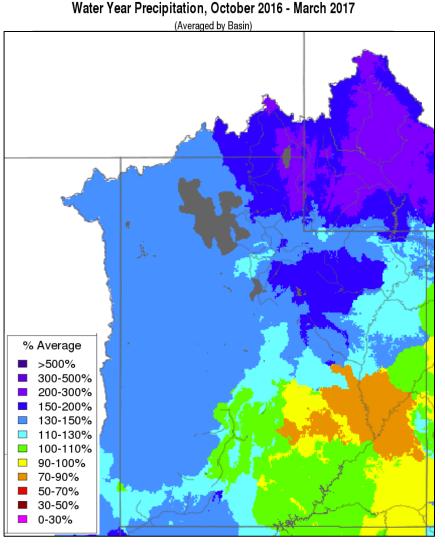


Significant precipitation the final 7-10 days of March



### March Weather: Precipitation





Duchesne: 110% Provo: 95% Duchesne: 150% Provo: 150%

## March Weather: Temperature

Another Warm Month

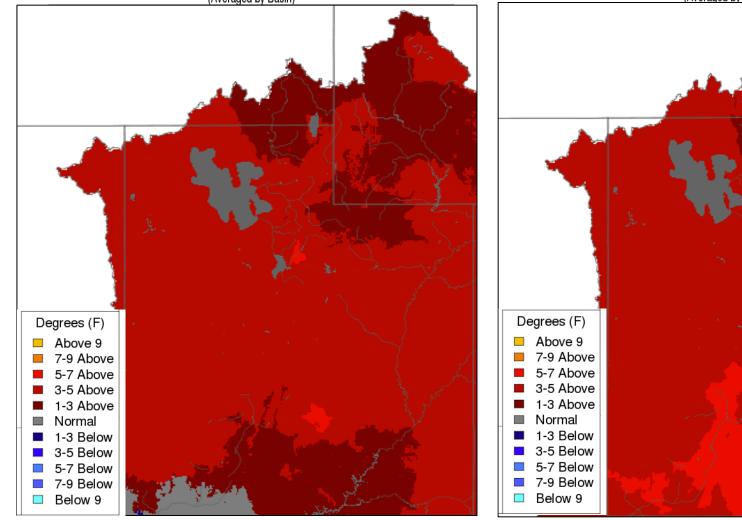
Some mean daily temperatures reached 15-25 degrees above average



(Averaged by Basin)

Max Temp - Monthly Deviation - March 2017

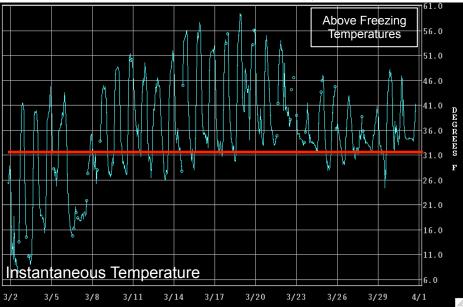
(Averaged by Basin)

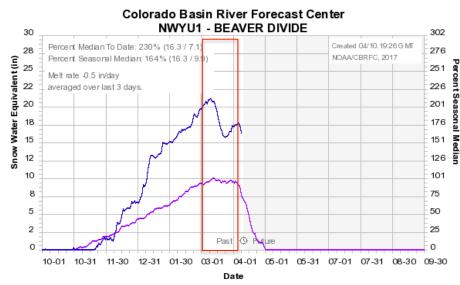


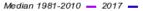
### March Weather: Temperature

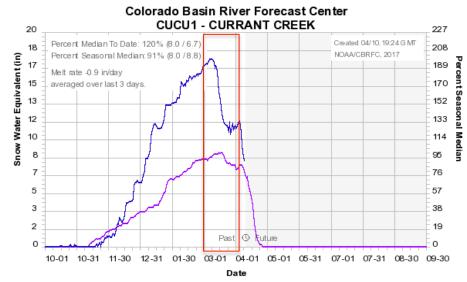
#### Beaver Divide SNOTEL:8.300 ft 59.0 Above Freezing Temperatures 54.0 49.0 44.089.0 34.0 29.0 24.0 19.0 14.0 9.0 Instantaneous Temperature 4.0 3/23 3/26 4/1 3/5 3/8 3/11 3/14 3/17 3/20 3/29

#### Currant Creek SNOTEL:8,000 ft



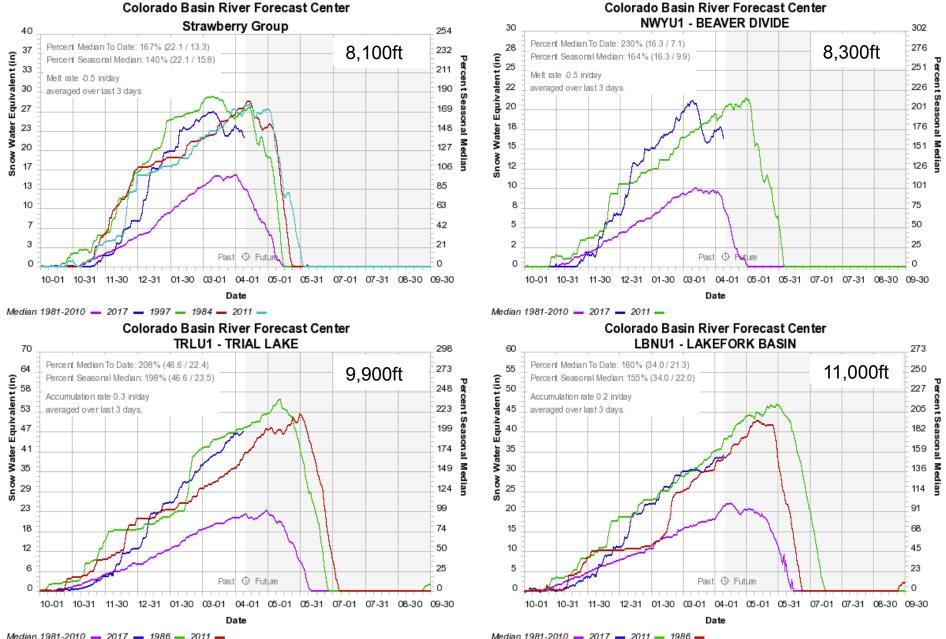






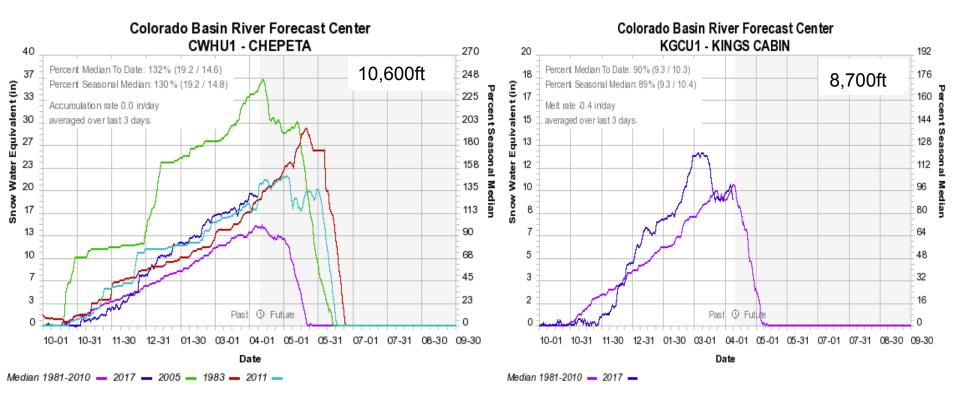
Median 1981-2010 - 2017 -

### March Weather: Temperature Impacts on Snowpack



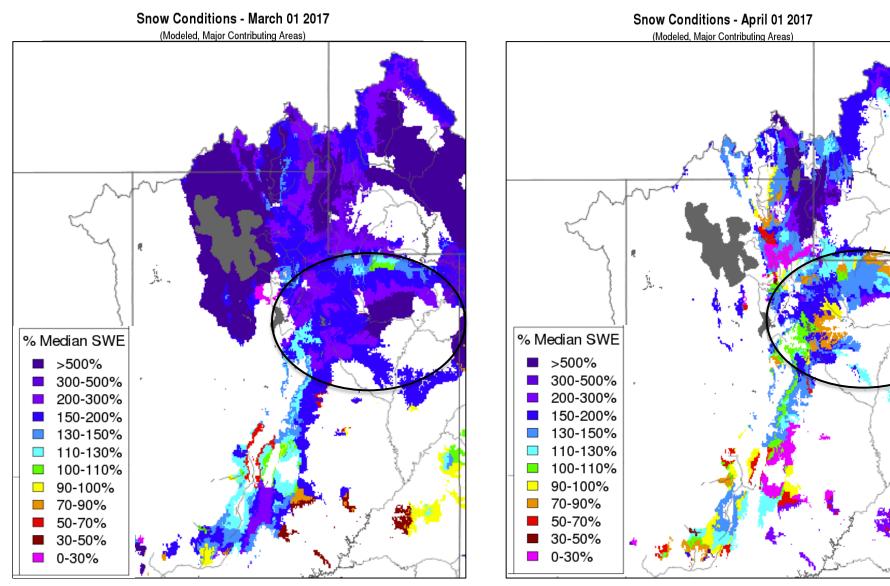
Median 1981-2010 - 2017 - 2011 - 1986 -

### March Weather: Temperature Impacts on Snowpack



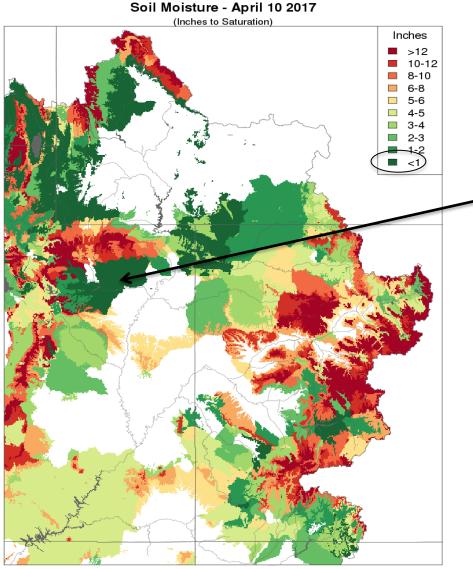
### March Weather: Temperature Impacts on Snowpack

CBRFC MODEL SNOW (% median):



### March Weather: Impacts to Soil Moisture

**Current Model Soil Saturation Conditions** 



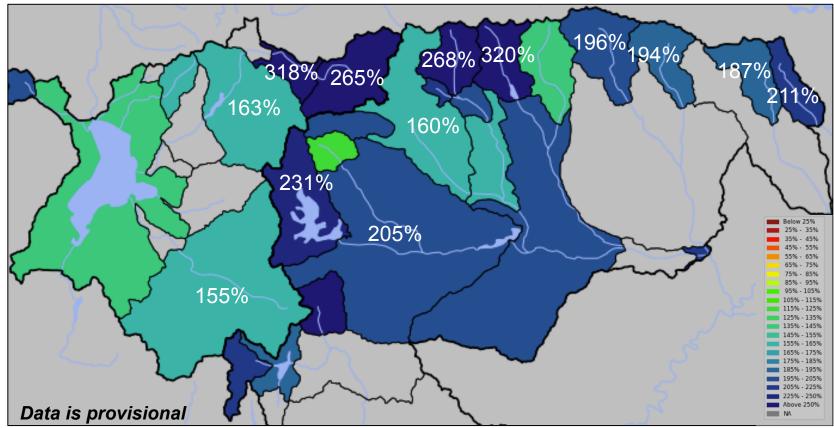
Lower elevation areas with significant snowpack in early March are saturated in the hydrologic model due to recent melt

\*\*\*Not a representation of above / below average soil moisture conditions

Prepared by NOAA, Colorado Basin River Forecast Center Salt Lake City, Utah, www.cbrfc.noaa.gov

### March Weather: Streamflow Impacts

March % of Average Unregulated Streamflow

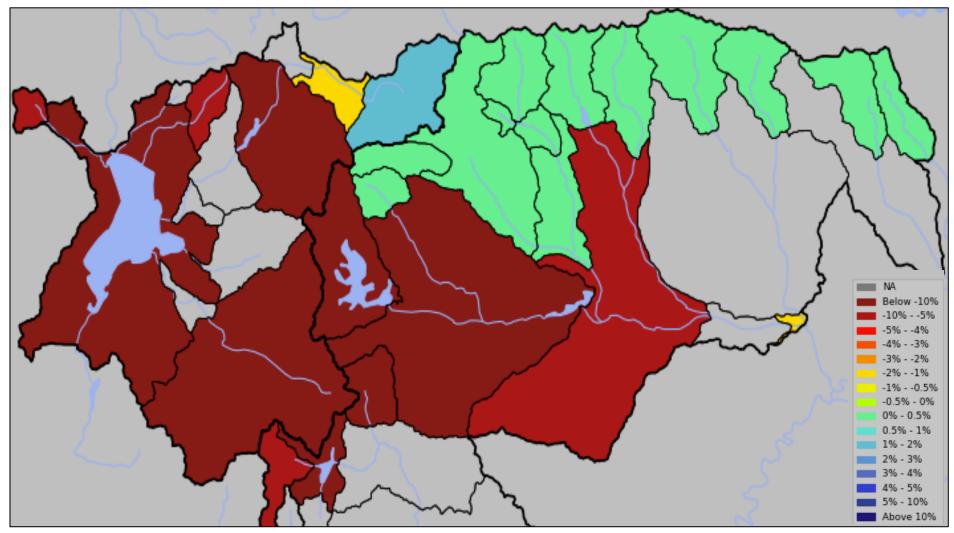


#### March Record Volumes (Rank/POR)

Provo-Woodland: 1/52 Provo-Hailstone: 1/62 West Fork-Duchesne: 1/37 Upper Stillwater: 1/52 South Fork-Rock Creek: 1/64 Rock Creek-Mt Home: 1/80 Duchesne-Knights: 1/100 Uinta River-Neola: 1/27 Lake Fork-Moon Lake Inflow: 1/75 Duchesne River-Randlett: 1/75

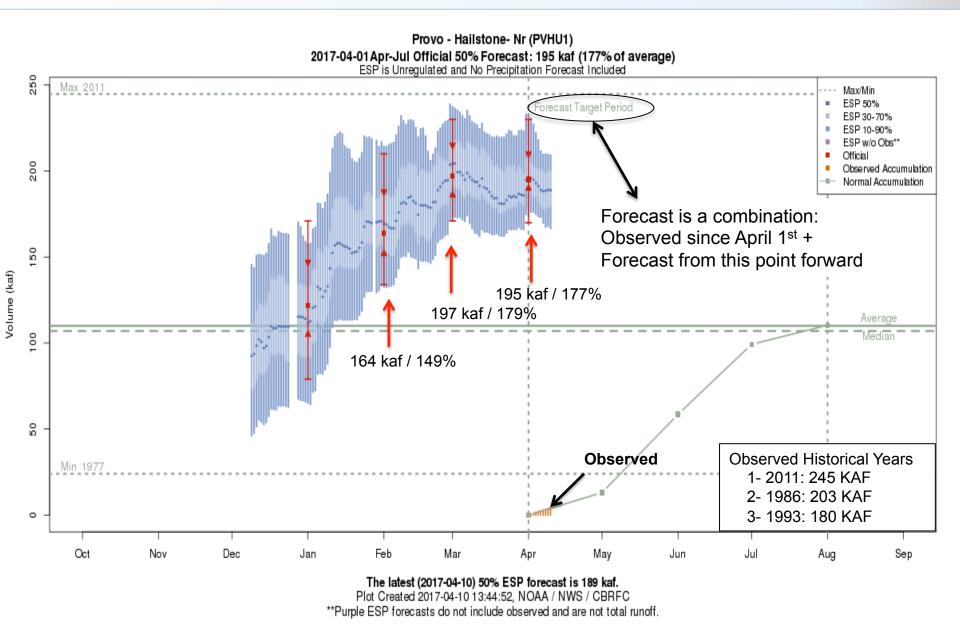
### April 1<sup>st</sup> Water Supply Forecasts

April-July Forecast Streamflow Volumes (% of Average Change from March 1<sup>st</sup> Forecasts)

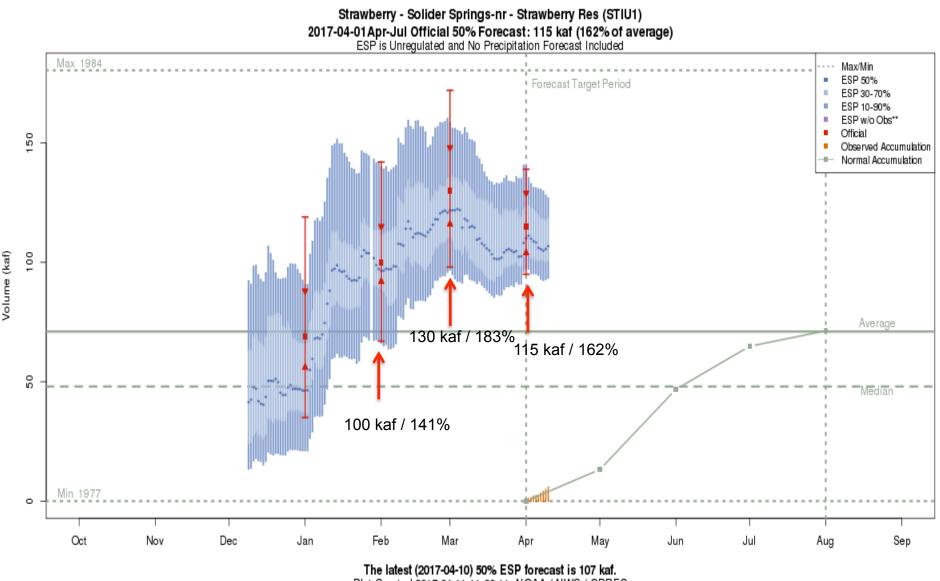


Forecasted percent of average change from ~20% decrease to no change since March  $1^{st}$ 

### Forecasts: Provo nr Hailstone

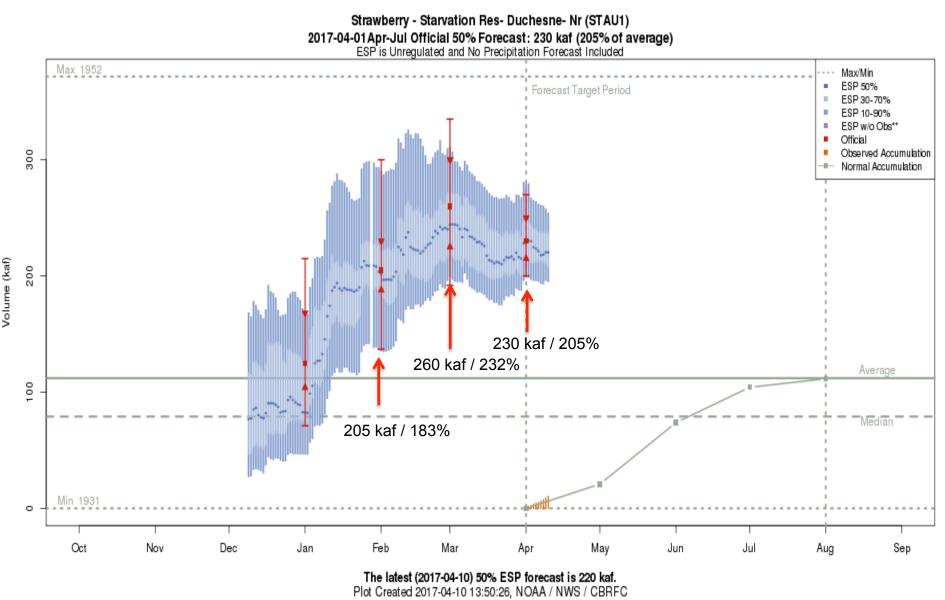


### Forecasts: Strawberry nr Solider Springs



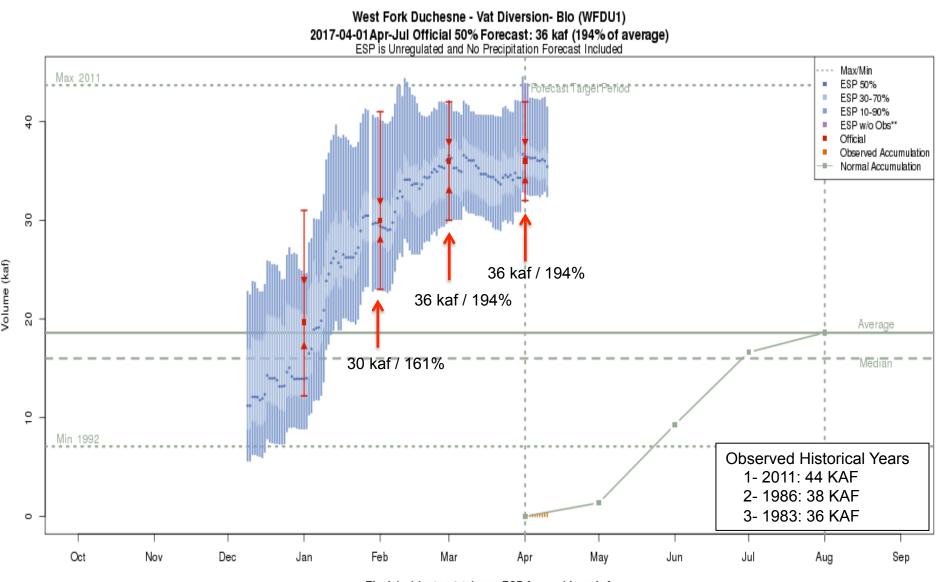
Plot Created 2017-04-11 11:39:11, NOAA / NWS / CBRFC \*\*Purple ESP forecasts do not include observed and are not total runoff.

### Forecasts: Starvation Reservoir



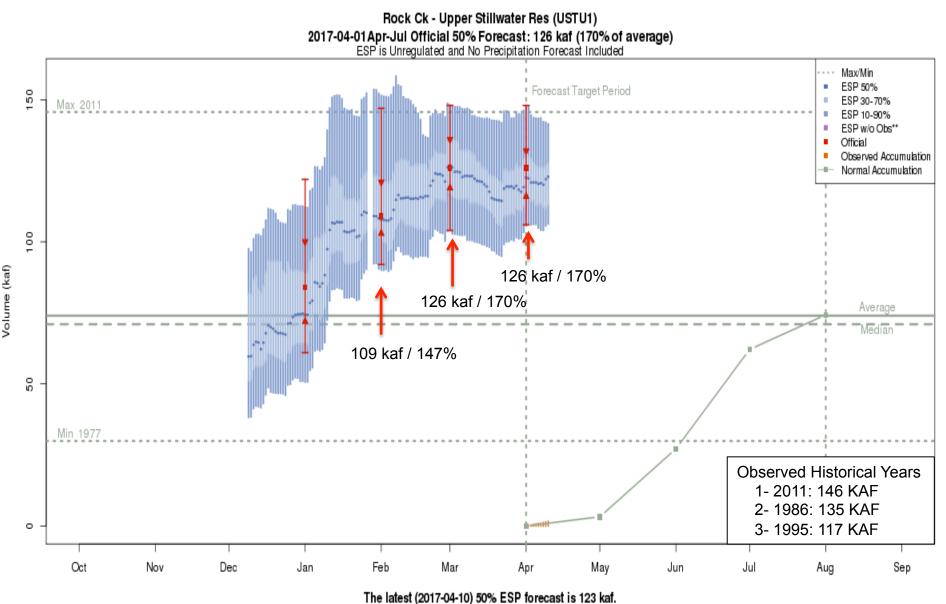
\*\*Purple ESP forecasts do not include observed and are not total runoff.

### Forecasts: West Fork below Vat



The latest (2017-04-10) 50% ESP forecast is 35 kaf. Plot Created 2017-04-10 13:56:52, NOAA / NWS / CBRFC \*\*Purple ESP forecasts do not include observed and are not total runoff.

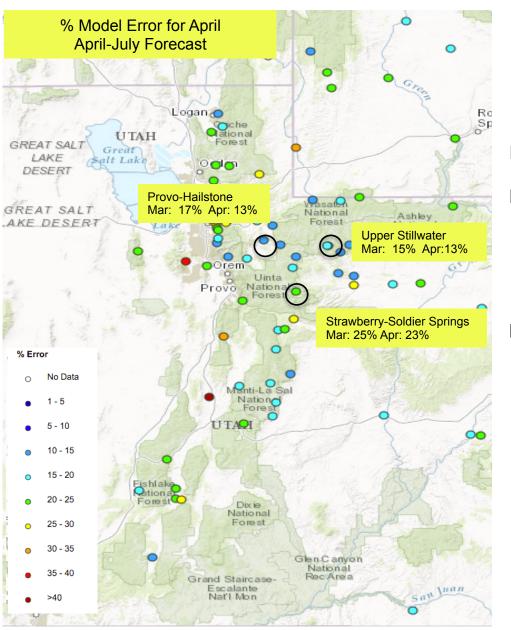
### Forecasts: Upper Stillwater Reservoir



Plot Created 2017-04-10 13:53:18, NOAA / NWS / CBRFC

\*\*Purple ESP forecasts do not include observed and are not total runoff.

#### Forecast Accuracy? How good are the forecasts in April?



#### Historical Model Error 1981-2010

Improvement in forecast error between March & April

Forecasts are better than just going with average

Primary sources of error from this point forward: Extreme weather (wet or dry) Correct model representation of snowpack Saturated lower elevations (near model max)

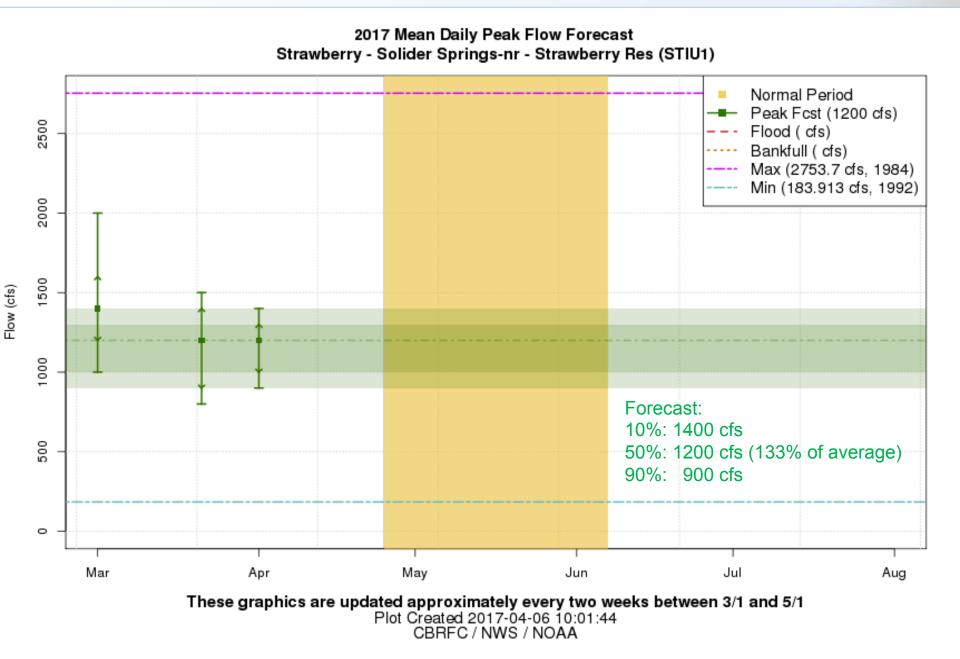
#### Long Lead Peak Flow Outlooks

MEAN DAILY PEAK FLOW FORECASTS IN CFS April 6, 2017

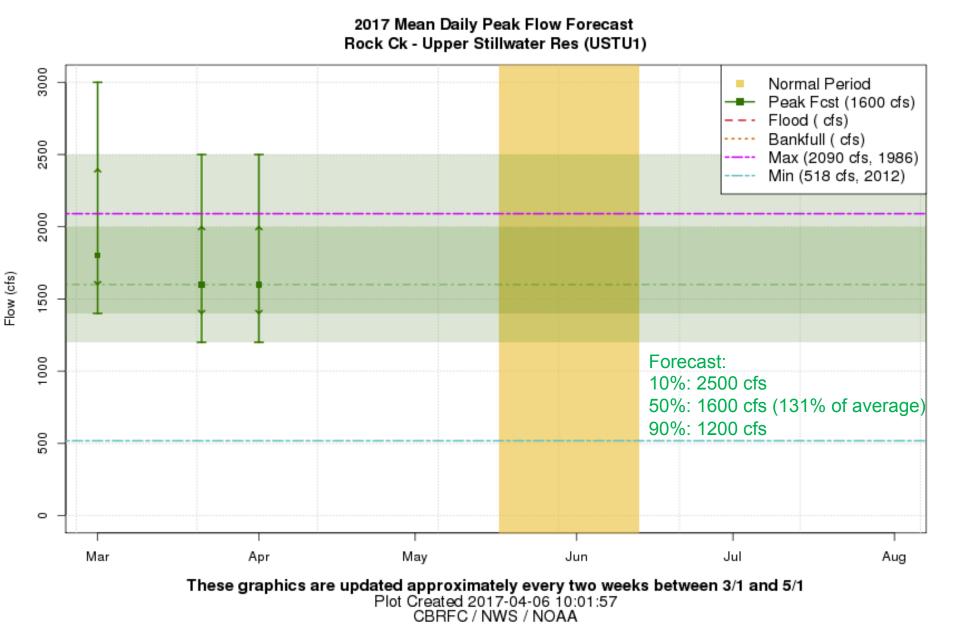
LOCATION	FLOOD FLOW	FCST DATE	FORECAST 90%	FLOWS 75%	50%	25%	10%	TYPE
BIG BRUSH CK - VERNAL, NR, RED FLEET RES, ABV		2017-04-04		250	300	350	400	UNREG
STRAWBERRY - SOLIDER SPRINGS, NR - STRAWBERRY	-999	2017-04-04	900	1000	1200	1300	1400	UNREG
CURRANT CK - CURRANT CK RES	-999	2017-04-04	450	550	600	650	750	UNREG
STRAWBERRY - STARVATION RES, DUCHESNE, NR	-999	2017-04-04	700	900	1100	1200	1400	REG
STRAWBERRY - STARVATION RES, DUCHESNE, NR	-999	2017-04-04	1900	2200	2500	3000	3500	UNREG
WEST FORK DUCHESNE - VAT DIVERSION, BLO	721	2017-04-04	200	250	300	350	450	REG
WEST FORK DUCHESNE - VAT DIVERSION, BLO	721	2017-04-04	350	450	500	600	700	UNREG
DUCHESNE - TABIONA, NR	2730	2017-04-04	1000	1200	1400	1800	2000	REG
DUCHESNE - TABIONA, NR	2730	2017-04-04	1500	1700	1900	2200	2500	UNREG
ROCK CK - UPPER STILLWATER RES	-999	2017-04-04	1200	1400	1600	2000	2500	UNREG
DUCHESNE - DUCHESNE, NR, KNIGHT DIV, ABV	-999	2017-04-04	1700	2000	2500	3000	4000	REG
DUCHESNE - DUCHESNE, NR, KNIGHT DIV, ABV	-999	2017-04-04	2500	3000	3500	4500	5000	UNREG
PROVO - WOODLAND, NR	3114	2017-04-04	1900	2100	2350	2850	3150	REG
PROVO - WOODLAND, NR	3114	2017-04-04	1700	1900	2100	2500	2900	UNREG

UNREG= Peak flow forecasts are unregulated and do not account for upstream diversions/regulation. REG= Peak flow forecasts are regulated based on assumptions of upstream diversions/regulations. FLOOD= Flood flow. -9999 = no flood flow Regulated flow at Provo-Woodland includes diversions from the Duchesne Tunnel whereas unregulated flows do not.

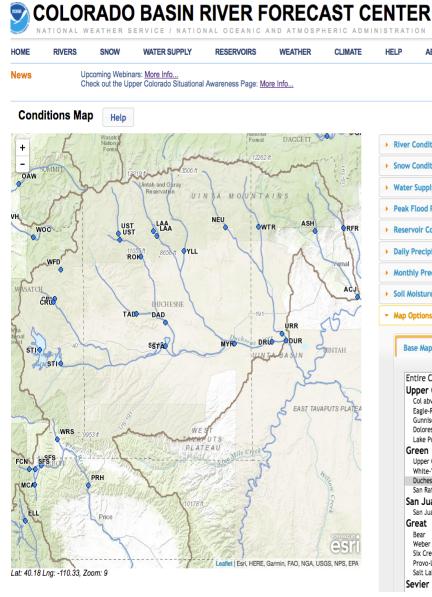
#### Long Lead Peak Flow Outlook: Strawberry nr Solider Springs



#### Long Lead Peak Flow Outlook: Upper Stillwater Inflow

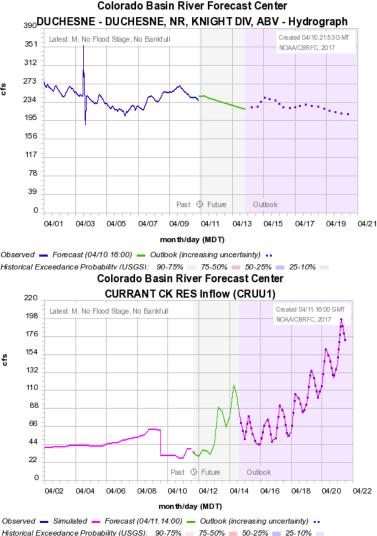


### **10-Day Deterministic Streamflow Forecasts**



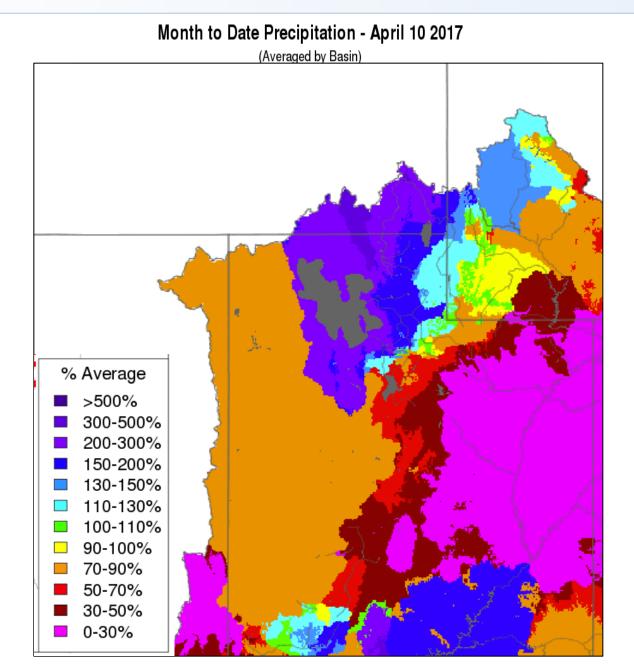
www.cbrfc.noaa.gov

						<sub>390</sub> р
P AB	OUT	NEWS	SEARCI	4		351 312
					-	273
					cfs	234
					-	195
						156
iver Conditi	ons					117
now Conditi	ons					78
ater Supply	Forecasts					39
eak Flood P	robablity					0
eservoir Co	nditions					
aily Precipit	ation					rved 🗕
onthly Prec					Histor	rical Ex
oil Moisture						220
						198
ap Options						176
Base Map	Bound	aries	Zoom Areas		cfs	154
	<u> </u>				0	132
Entire CE Upper C	BRFC C <b>olorado</b>			<u>Help</u>		110
Col abv	Kremmling Daring Fork					88
Gunniso Dolores						66 - 44 -
Lake Po Green	well					44 22
Upper G White-Y						0
Duchesn		d				
San Jua San Jua	n				O.L	
Great	1					rved 🗕 rical Ex
Bear Weber					R	ett
Provo-U	ks-Jordan tah Lake					
Salt Lak Sevier	e					ow
					ما 4	· ~ ·

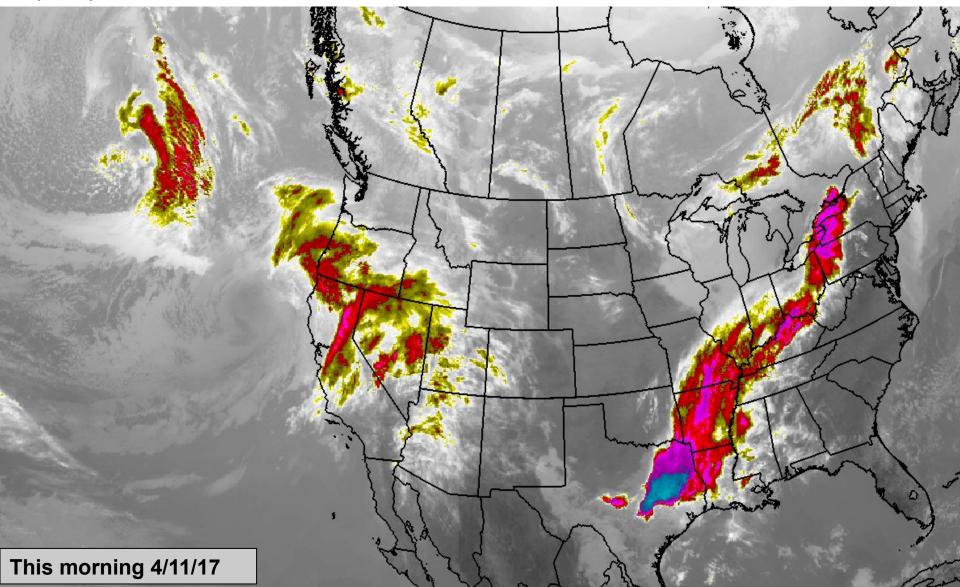


Better tool when melt begins. Regulated flow. Flow you would expect to see in the river. Updated every morning by 10 am.

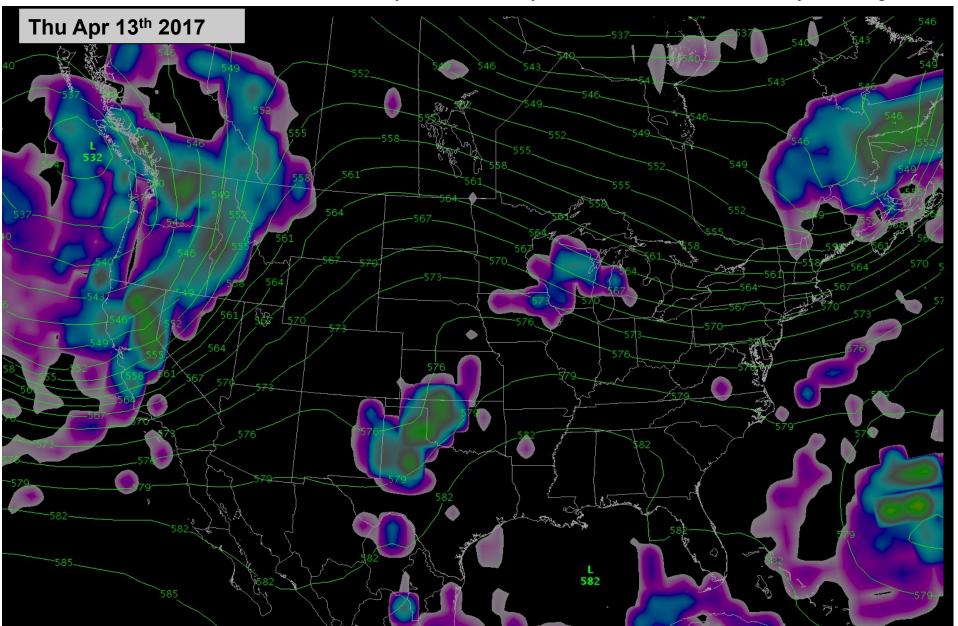
#### April Weather: Precipitation so far....



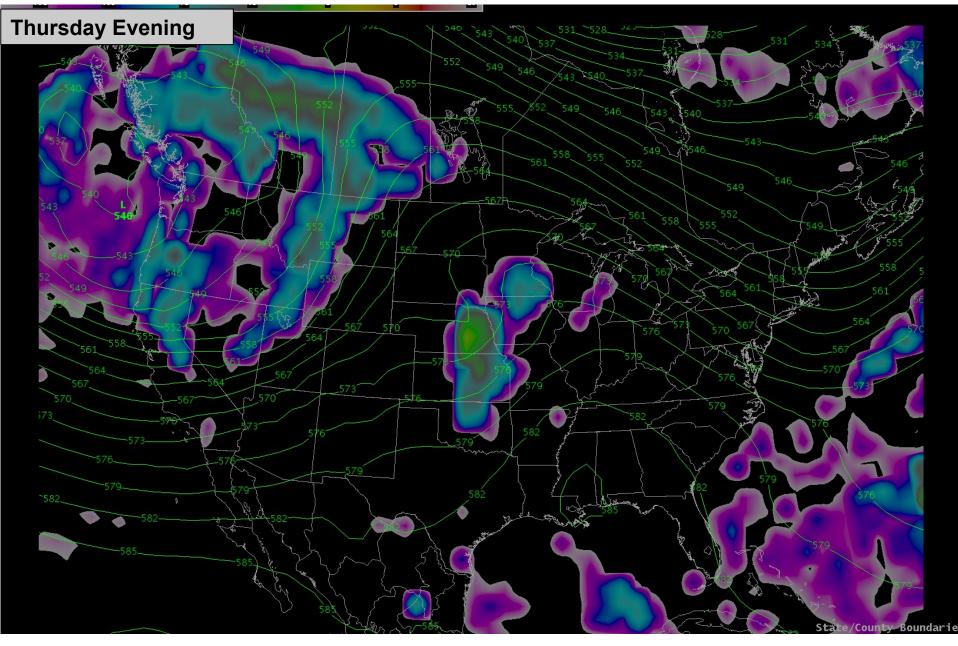
High clouds increasing today ahead of next storm. Storm will weaken with little chance of precipitation.



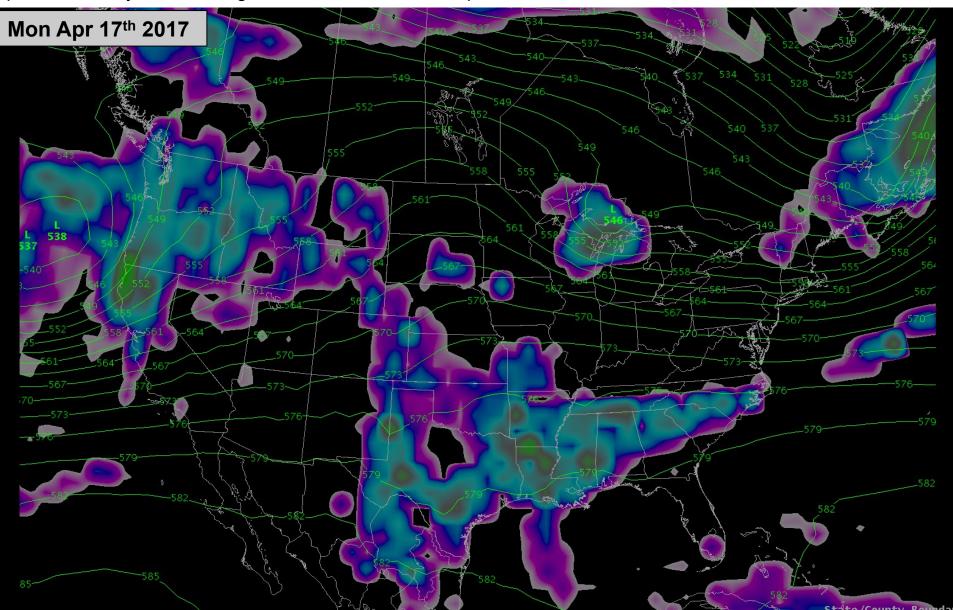
A warm southwest flow Wednesday and Thursday before next storm Thursday evening.

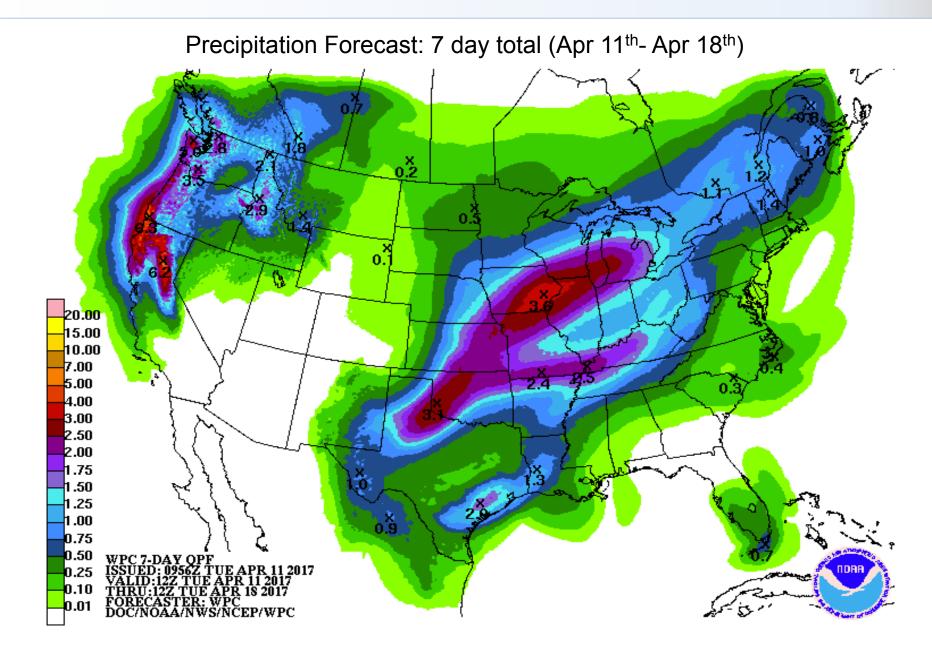


Cold front arrives Thursday evening but loses support. Minimal precipitation will be north of SLC.



Series of storms over the next week. Limited precip with best chance north of SLC. Models suggest weather pattern will stay active through at least the 3<sup>rd</sup> week of April.





# **Key Points/Discussion**

#### Key Points:

- Melted significant amount of lower elevation snow in March
  - Benefits to reducing (not eliminating) flood threats
- Lower elevation areas are saturated (model)
- Some of previous forecast April-July volume ended up in March (lower elevation basins)
- April-July forecasted volumes decreased or remained unchanged
- Significant snowpack still remains at high elevations
- Significant runoff and above average peak flows expected in Duchesne and Provo River Basins
- At this time April looks active with a series of storms and dry/warm periods however precipitation looks limited for the Duchesne and Provo River Basins.
- May see decreasing trend or minimal impact to water supply forecasts by midmonth

**Operations Discussion** 

- We can use future reservoir release and diversion schedules
  - <u>cbrfc.operations@noaa.gov</u> and Ashley

Next briefing date?