CBRFC May 2017 CUWCD Briefing

1pm May 11, 2017
Ashley Nielson
Senior Hydrologist

Today's Presentation

April Weather

Below normal precipitation
Below normal mean monthly temperatures

Snowpack conditions

Melt continued < 9000 ft in April
No melt and some accumulation > 9000 ft in April
Significant snow remains at high elevations
Melt at all elevations with warm first 10 days of May

- April 2017 Water Supply Forecast Overview Minor decreases to little change in forecasts
- Upcoming Weather
- Current Conditions

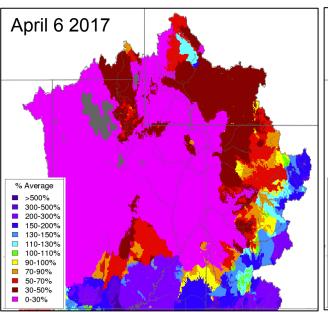
10-Day Streamflow Forecasts

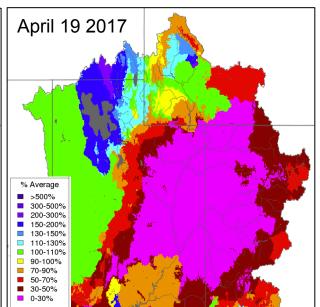
April Weather: Precipitation distribution over the month

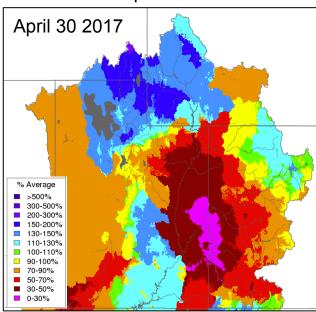
Storms tracked through the middle of the CBRFC area early in the month mostly benefitting basins in Colorado

A couple of systems brushed by the very northern part of the area during the second two weeks of the month.

Widespread precipitation the final week of April

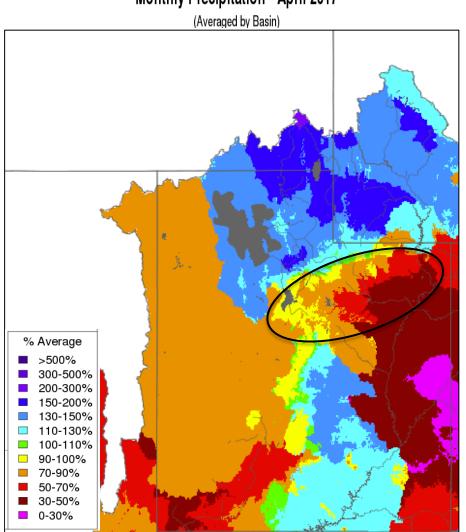




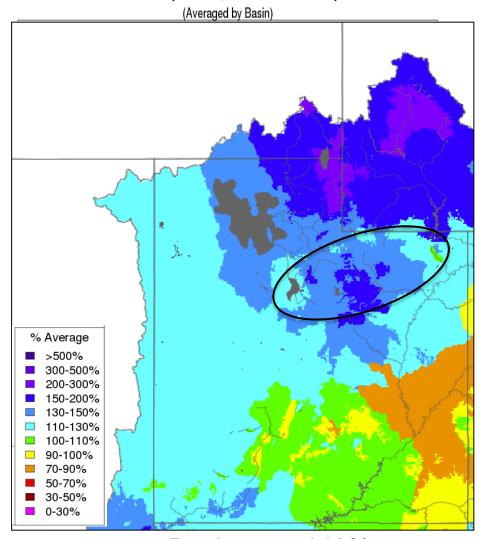


April Weather: Precipitation

Monthly Precipitation - April 2017



Water Year Precipitation, October 2016 - April 2017



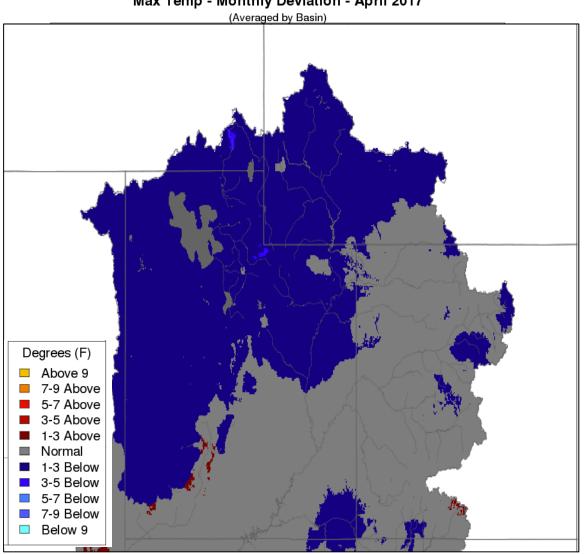
Duchesne: 75% Provo: 90%

Duchesne: 140% Provo: 145%

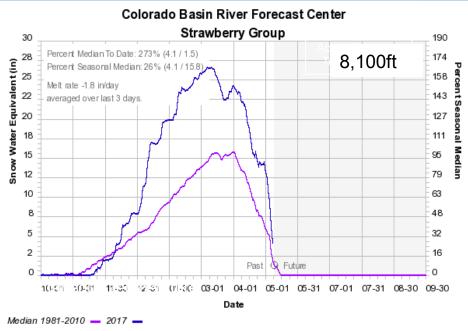
April Weather: Temperature

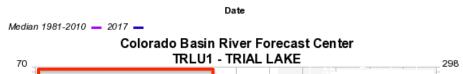
Below normal mean monthly temperatures Periods of both unsettled weather and above average temperatures

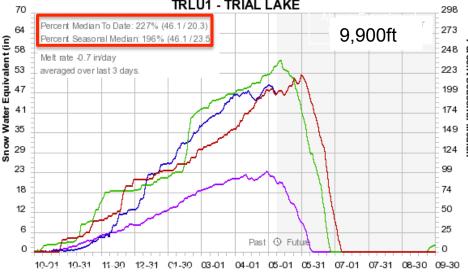
Max Temp - Monthly Deviation - April 2017



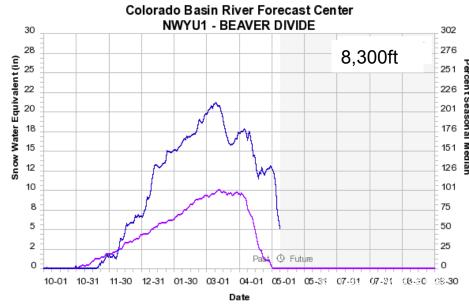
Snowpack Conditions: SNOTEL





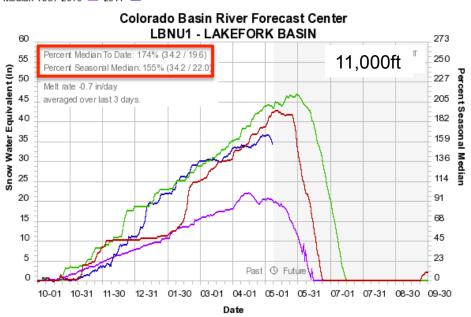


Median 1981-2010 - 2017 - 1986 - 2011 -

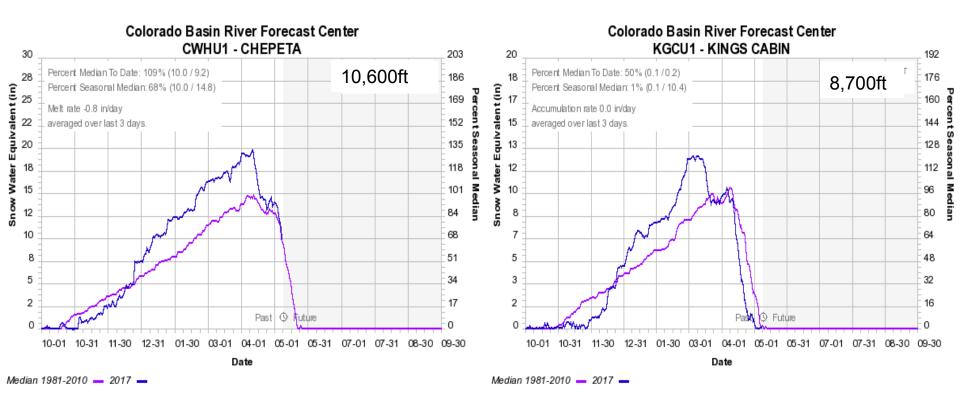




Median 1981-2010 - 2017 - 2011 - 1986 -

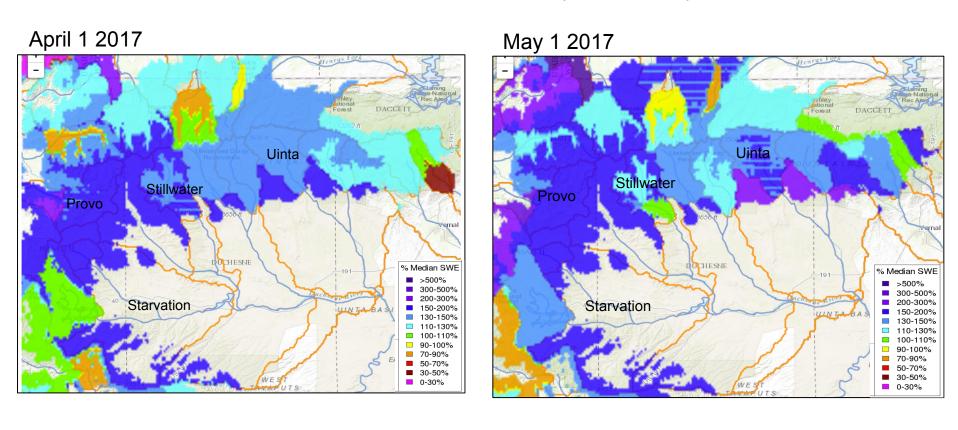


Snowpack Conditions: SNOTEL



Snowpack Conditions: CBRFC MODEL

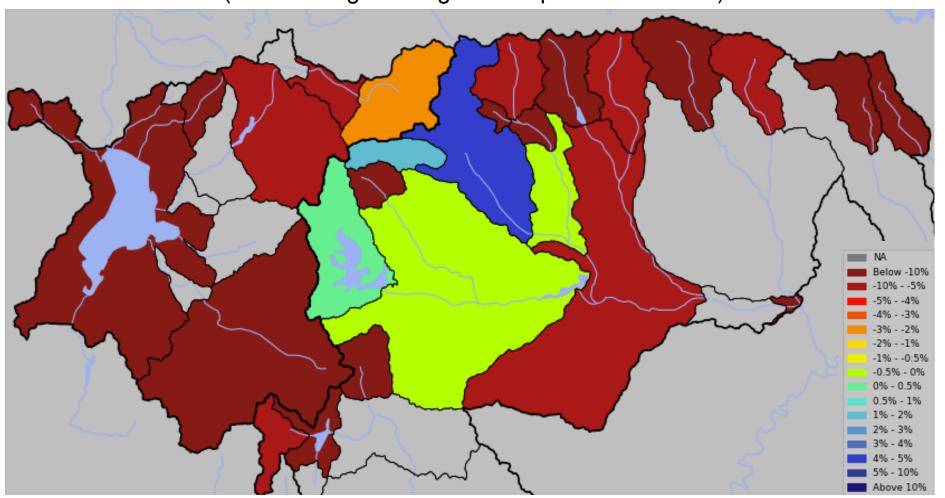
CBRFC MODEL SNOW (% median):



Similar snow conditions between April and May in the areas that contribute significantly to runoff

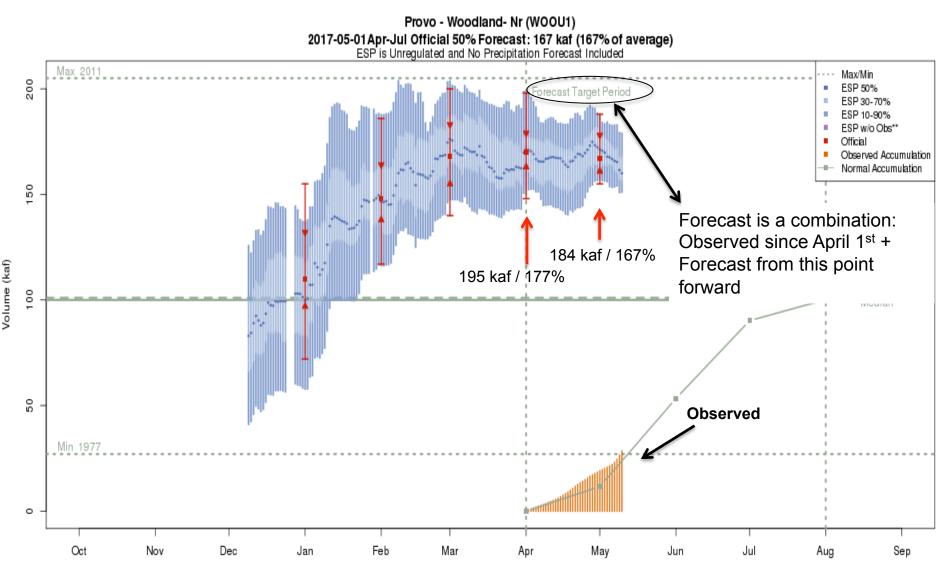
May1st Water Supply Forecasts

April-July Forecast Streamflow Volumes (% of Average Change from April 1st Forecasts)



~10-20% decrease or little to no change to forecasts since April 1st

Forecasts: Provo nr Hailstone



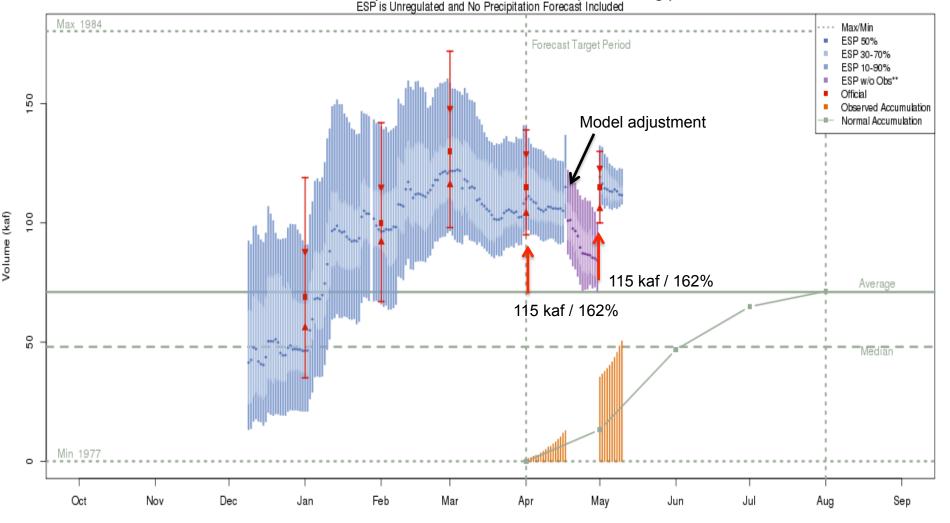
The most recent (2017-05-10) full period 50% ESP forecast is 160 kaf.
Plot Created 2017-05-10 17:00:43, NOAA / NWS / CBRFC
Forecasts in the forecast target period include observed values.

Forecasts: Strawberry nr Solider Springs

Strawberry - Solider Springs-nr - Strawberry Res (STIU1)

2017-05-01Apr-Jul Official 50% Forecast: 115 kaf (162% of average)

ESP is Unregulated and No Precipitation Forecast Included

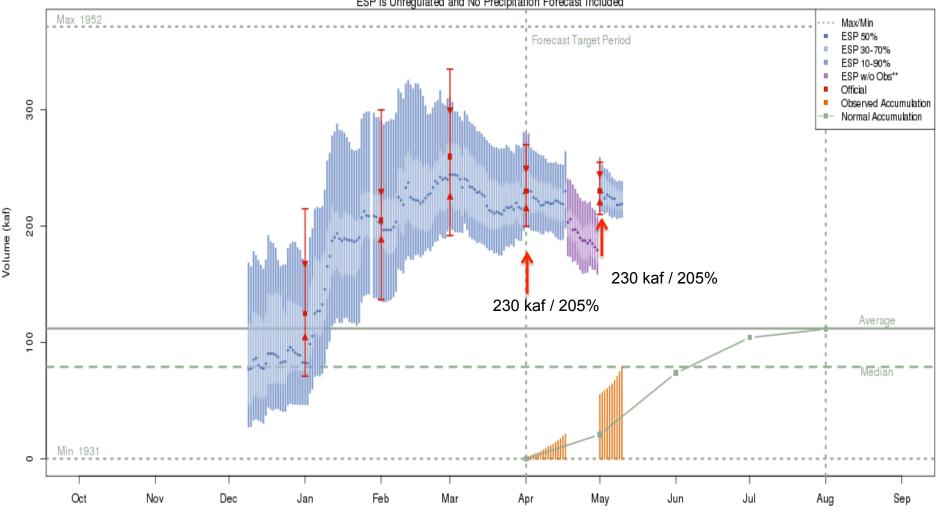


The most recent (2017-05-10) full period 50% ESP forecast is 112 kaf.
Plot Created 2017-05-10 16:53:21, NOAA / NWS / CBRFC

**Purple ESP forecasts do not include observed and are not total runoff.

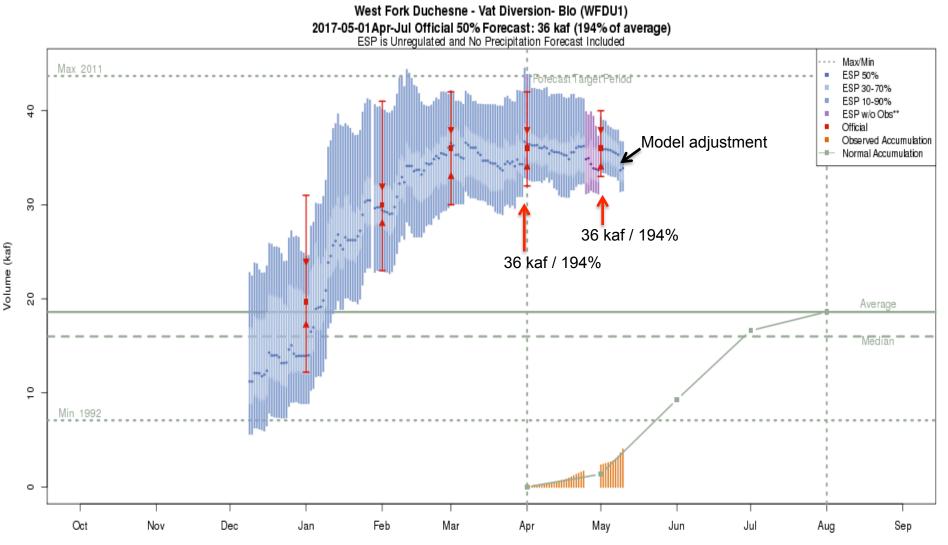
Forecasts: Starvation Reservoir

Strawberry - Starvation Res- Duchesne- Nr (STAU1)
2017-05-01Apr-Jul Official 50% Forecast: 230 kaf (205% of average)
ESP is Unregulated and No Precipitation Forecast Included



The most recent (2017-05-10) full period 50% ESP forecast is 219 kaf.
Plot Created 2017-05-10 16:52:06, NOAA / NWS / CBRFC
**Purple ESP forecasts do not include observed and are not total runoff.

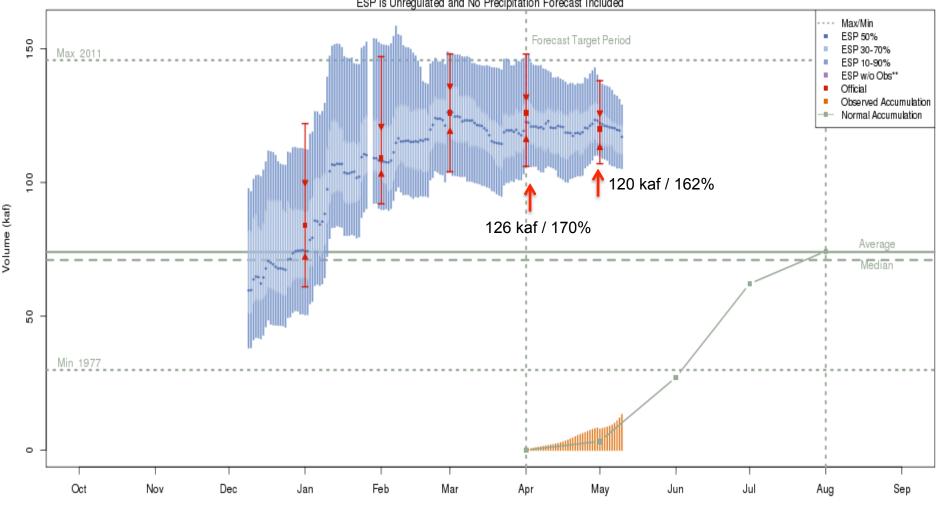
Forecasts: West Fork below Vat



The most recent (2017-05-10) full period 50% ESP forecast is 34 kaf.
Plot Created 2017-05-10 17:00:21, NOAA / NWS / CBRFC
**Purple ESP forecasts do not include observed and are not total runoff.

Forecasts: Upper Stillwater Reservoir



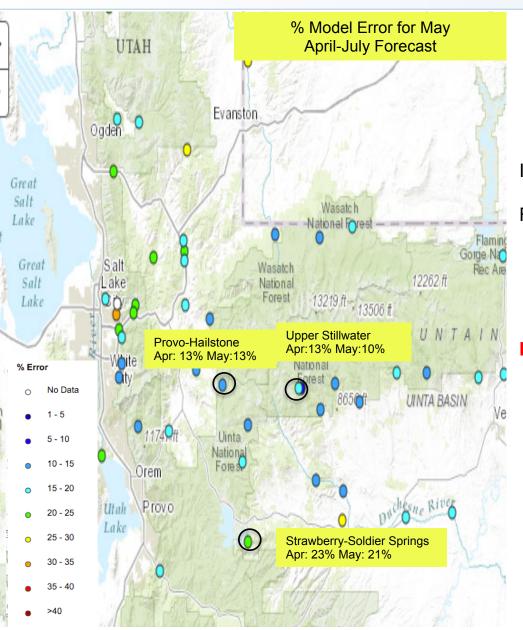


The most recent (2017-05-10) full period 50% ESP forecast is 117 kaf.

Plot Created 2017-05-10 16:55:46, NOAA / NWS / CBRFC

Forecasts in the forecast target period include observed values.

Forecast Accuracy? How good are the forecasts in May?



Historical Model Error 1981-2010

Improvement in forecast error between April & May

Forecasts are better than just going with average

Primary sources of error from this point forward:

Extreme weather (wet or dry)

Correct model representation of snowpack Consistency of meteorological model guidance

Long Lead Peak Flow Outlooks

MEAN DAILY PEAK FLOW FORECASTS IN CFS May 4, 2017

YOUNGYOU	TT 000	maam	DODDONOM	TIT ONG				
LOCATION	FLOOD	FCST	FORECAST	FLOWS				
	FLOW	DATE	90%	75%	50%	25%	10%	TYPE
DIG DRUGH CK - VERNAL, NR, RED FIEEM REC, ADV		2017-05-01	Peak	ing in	the nex	t 10 Da	iyo	UNREC
STRAWBERRY - SOLIDER SPRINGS, NK - STRAWBERRY	-999	2017-05-01				1300	1400	UNREG
CURRANT CK - CURRANT CK REG		2017-05-01	450	500	550	600	650	UNREC
STRAUBERRY - STARVATION RES, DUCHESNE, NR	_999	2017-05-01	700	800	900	1000	1100	REC
STRANDERRY STADUATION RES, DUCHESNE, NR	999	2017-05-01	1900	2200	2400	2600	3000	UNDEC
WEST FORK DUCHESNE - VAT DIVERSION, BLO	721	2017-05-01	200	250	300	350	450	REG
WEST FORK DUCHESNE - VAT DIVERSION, BLO	721	2017-05-01	350	400	450	500	600	UNREG
DUCHESNE - TABIONA, NR	2730	2017-05-01	1000	1200	1400	1700	1900	REG
DUCHESNE - TABIONA, NR	2730	2017-05-01	1500	1700	1900	2000	2300	UNREG
ROCK CK - UPPER STILLWATER RES	-999	2017-05-01	1200	1400	1600	1800	2300	UNREG
DUCHESNE - DUCHESNE, NR, KNIGHT DIV, ABV	-999	2017-05-01	1800	2200	2500	2700	3000	REG
DUCHESNE - DUCHESNE, NR, KNIGHT DIV, ABV	-999	2017-05-01	2500	3000	3500	4000	4500	UNREG
PROVO - WOODLAND, NR	3114	2017-05-01	1850	2150	2450	2650	2900	REG
PROVO - WOODLAND, NR	3114	2017-05-01	1650	1850	2100	2200	2400	UNREG

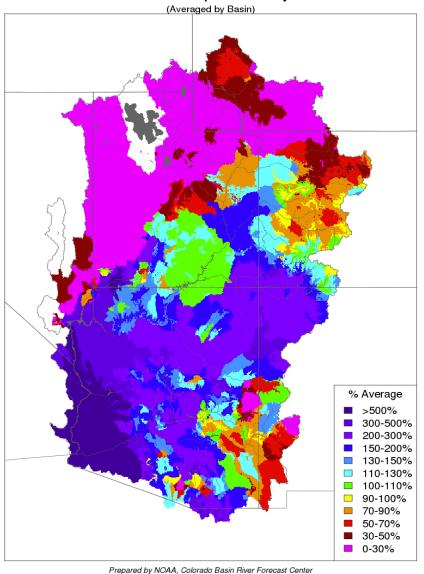
UNREG= Peak flow forecasts are unregulated and do not account for upstream diversions/regulation. REG= Peak flow forecasts are regulated based on assumptions of upstream diversions/regulations.

FLOOD= Flood flow. -9999 = no flood flow

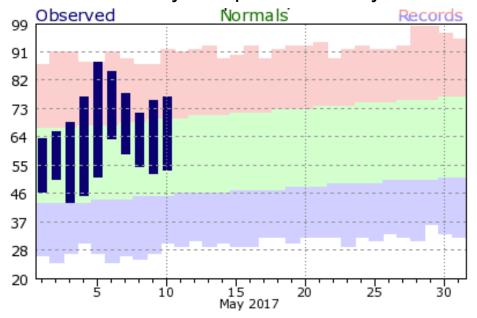
Regulated flow at Provo-Woodland includes diversions from the Duchesne Tunnel whereas unregulated flows do not.

May Weather: Precipitation and temperature so far....





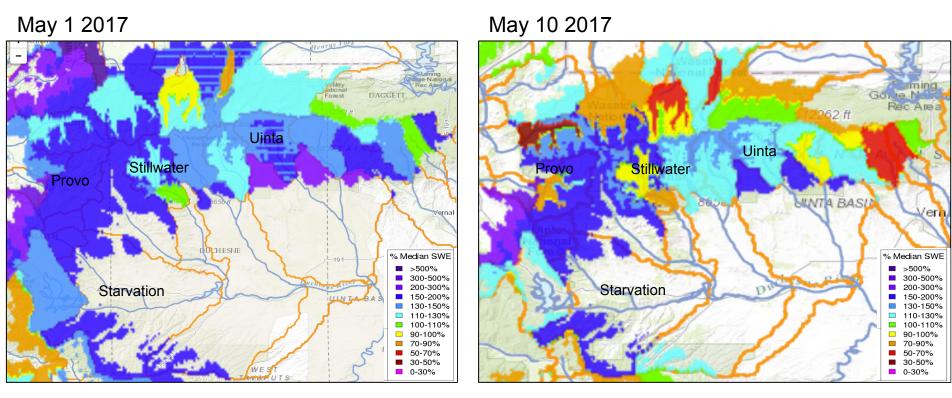
Salt Lake City Temperature: May 2017



Prepared by NOAA, Colorado Basin River Forecast Center Salt Lake City, Utah, www.cbrfc.noaa.gov

Current snow conditions

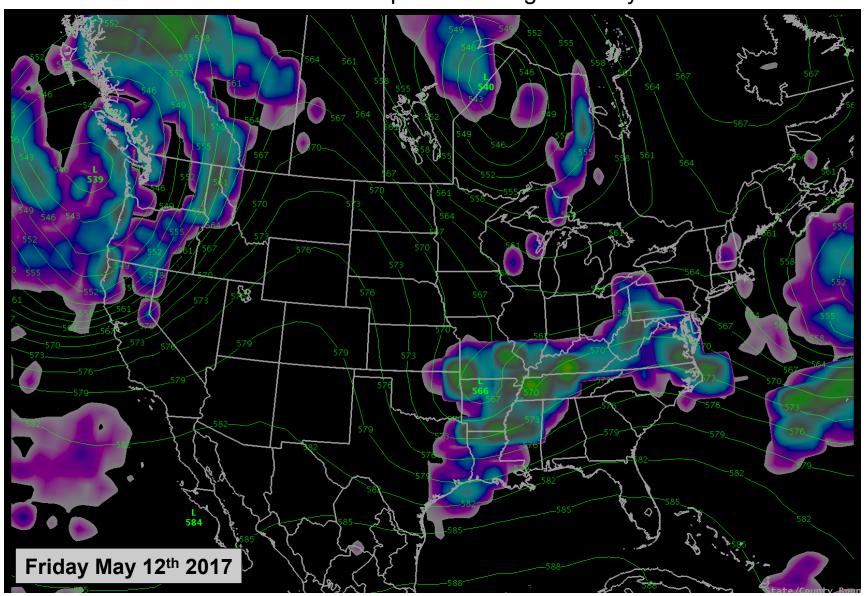
CBRFC MODEL SNOW (% median):



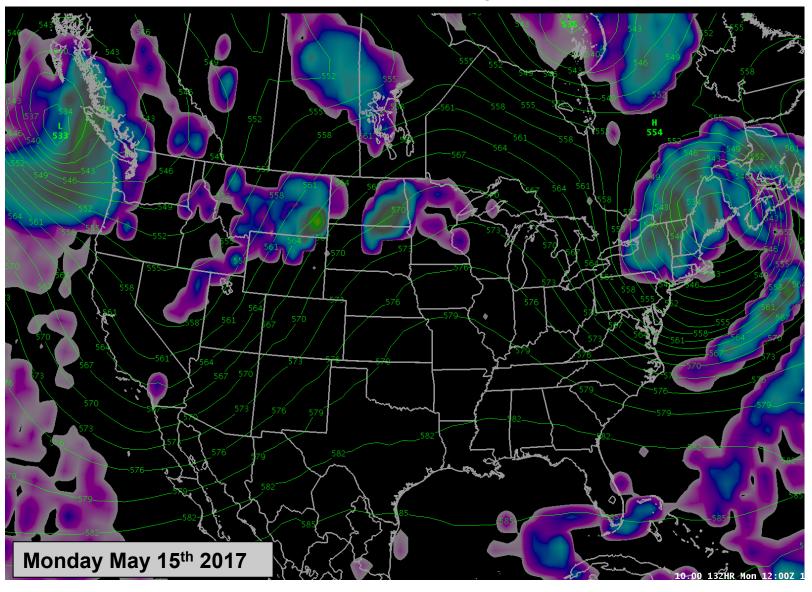
Snow has decreased as a % of median since the first of the month due to warm temperatures and melt.

There is uncertainty in model snowpack especially during the melt period. We verify model snow with observed streamflow, SNOTEL (if not melted out), and satellite images (if not cloudy).

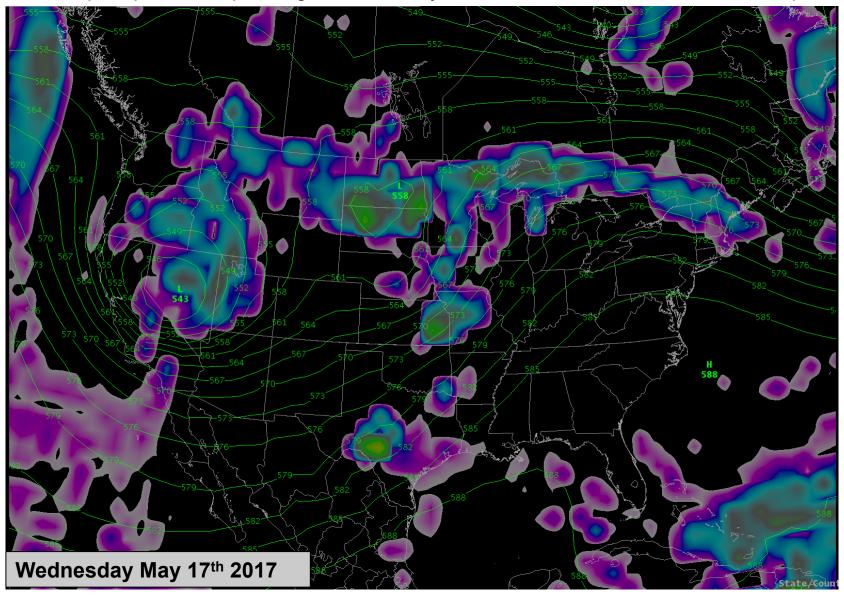
Ridge of high pressure over the area before the next weather system. Above average temperatures and continued snowmelt expected through Sunday.



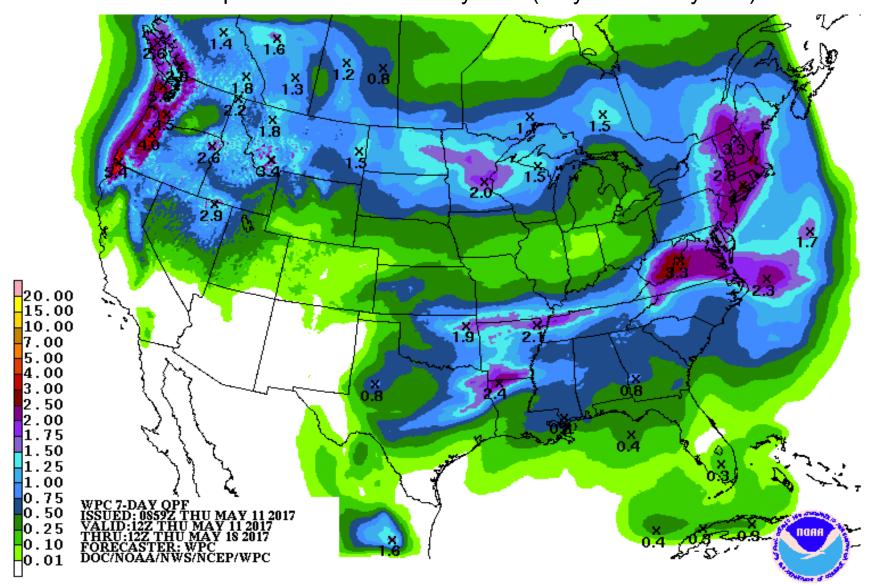
Models show storm system splitting. Expecting cooler temperatures and increasing chances for precipitation. Should result in decreasing streamflows.



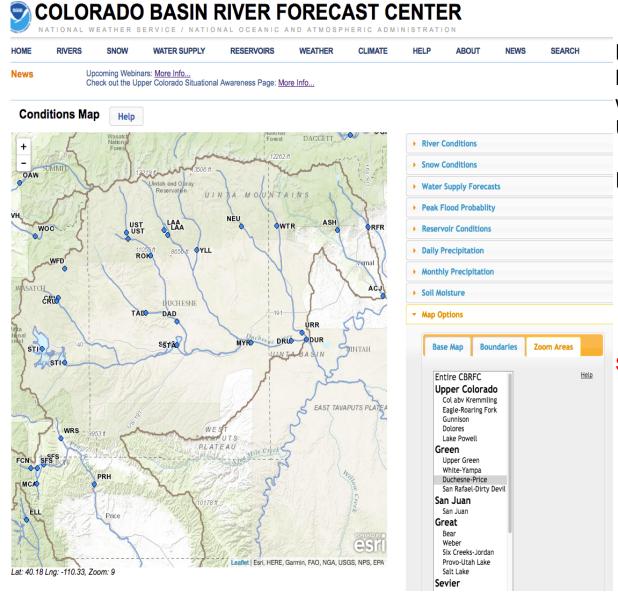
Models show another storm system impacting the region next week. Below normal temperatures and chances of precipitation depending on track of system. Models are inconsistent at this point.



Precipitation Forecast: 7 day total (May 10th – May 17th)



10-Day Deterministic Streamflow Forecasts



Best forecast to used when melt begins. Regulated flow. Flow you would expect to see in the river. Updated every morning by 10 am.

Forecasts include:

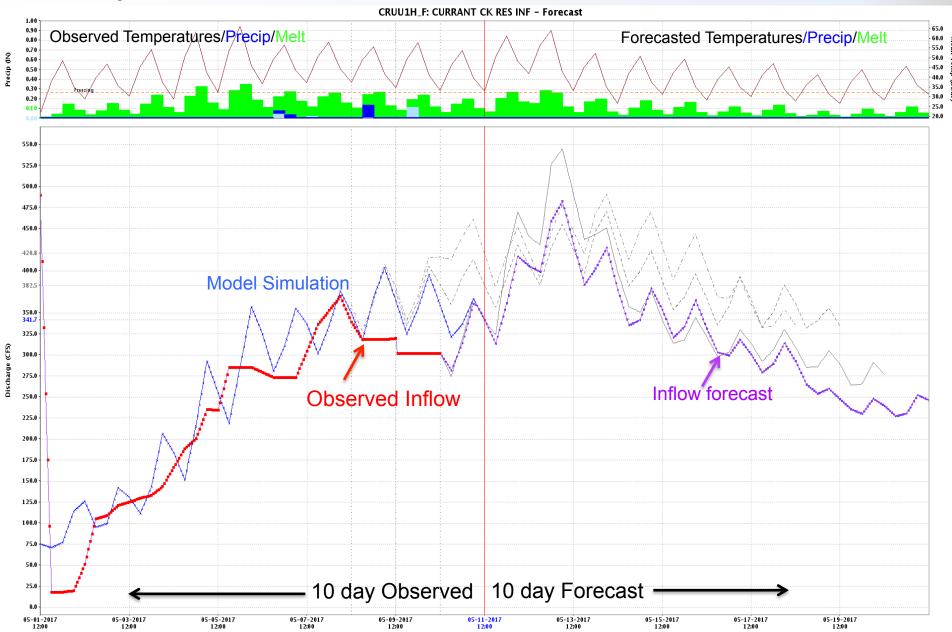
5 days of forecasted precip 10 days of forecasted temperatures

Sources of Errors/Inconsistency:

Model snow states
Consistency of meteorological models
Future weather
Assumptions about regulation/ diversions

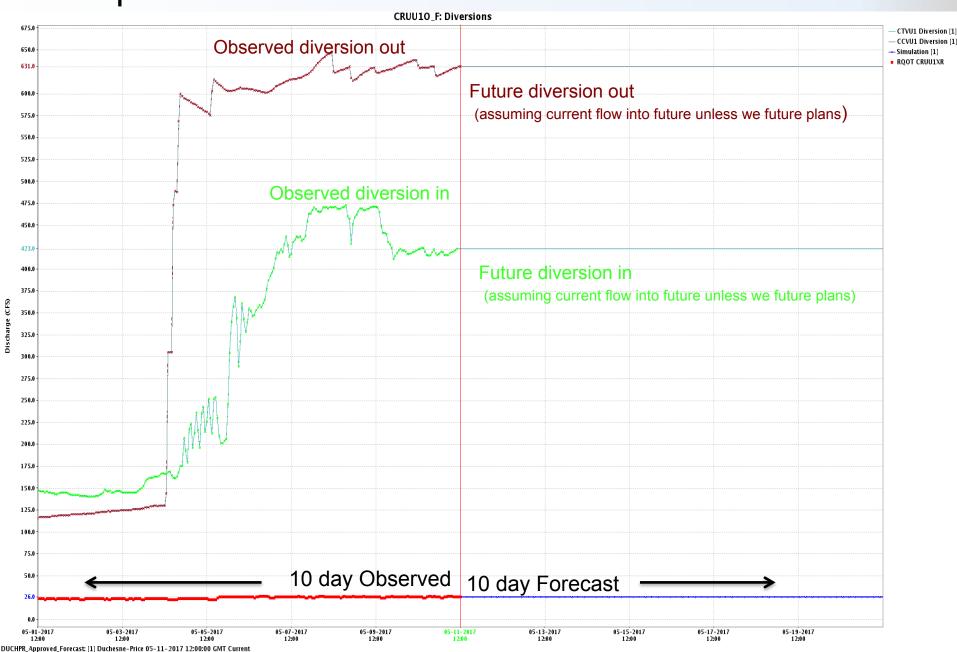
www.cbrfc.noaa.gov

Example from the model......

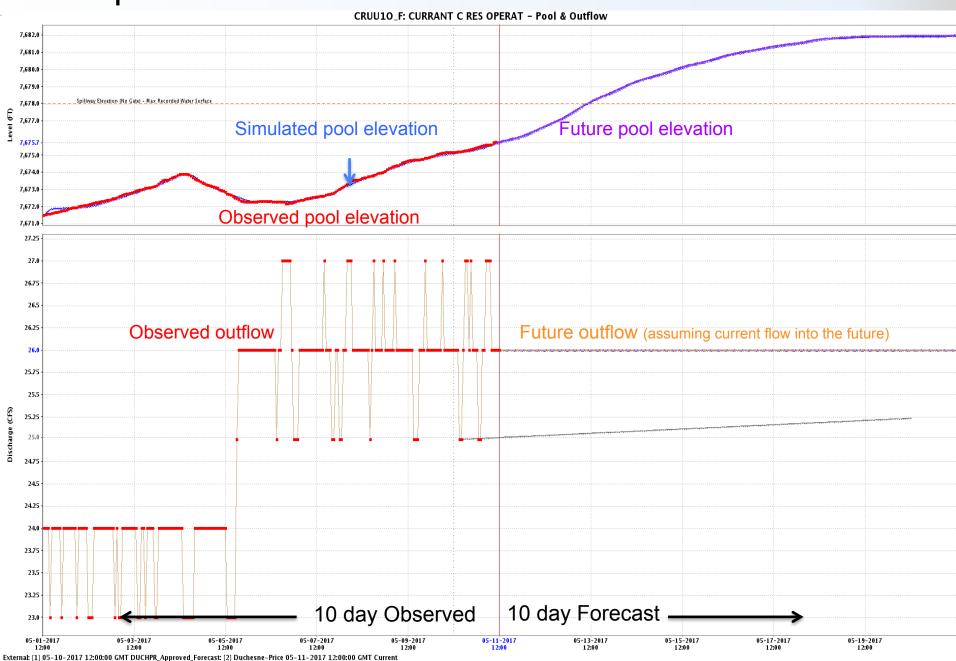


External: [1] 05-10-2017 12:00:00 GMT [2] 05-09-2017 12:00:00 GMT [3] 05-08-2017 12:00:00 GMT DUCHPR_Approved_Forecast: [4] Duchesne-Price 05-11-2017 12:00:00 GMT Current MergeScalars_Forecast: [5] pi_service_run 05-11-2017 12:00:00 GMT Current

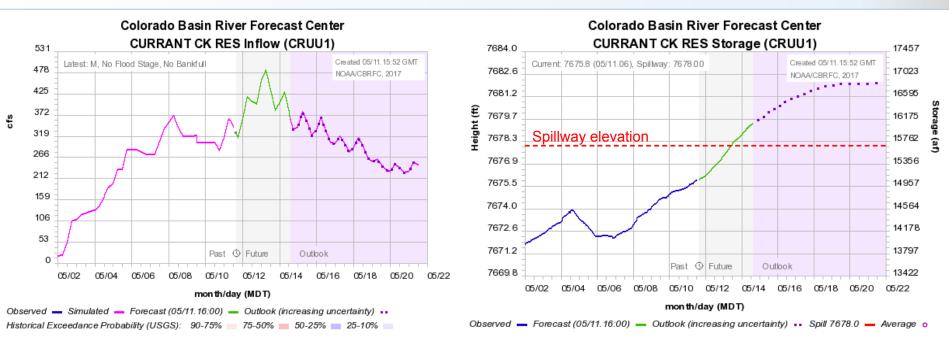
Example from the model......

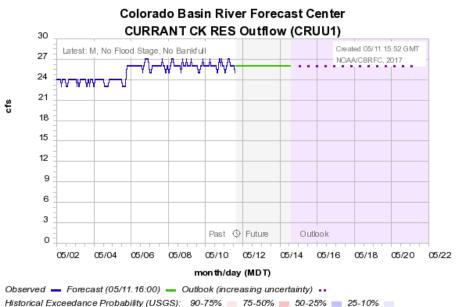


Example from the model......

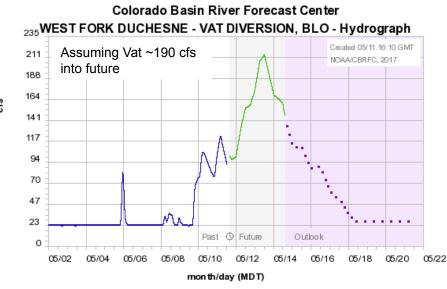


Resulting 10 day Streamflow Forecasts





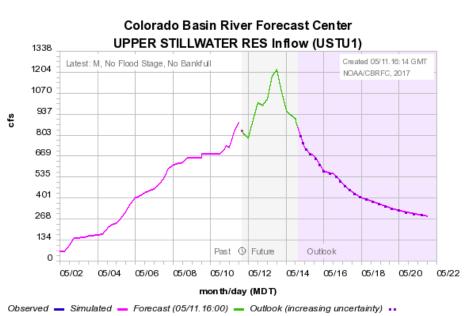
10 day Streamflow Forecasts

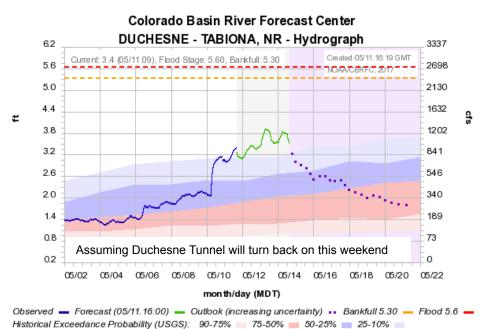


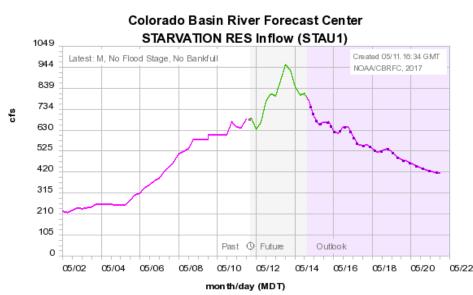
Observed — Forecast (05/11.16:00) — Outlook (increasing uncertainty) ••

Historical Exceedance Probability (USGS): 90-75% — 75-50% — 50-25% — 25-10% —

Historical Exceedance Probability (USGS): 90-75% 75-50% 50-25% 25-10%







Observed - Simulated - Forecast (05/11.16:00) - Outlook (increasing uncertainty) -

Historical Exceedance Probability (USGS): 90-75% 75-50% 50-25% 25-10%

Discussion

Forecast Discussion

- New West Fork-Duchesne inflow product
- Anything else?

Operations Discussion?
Thanks for the updates!