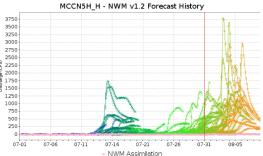
# **CBRFC Evaluation of NWM**

### **JULY 2018**

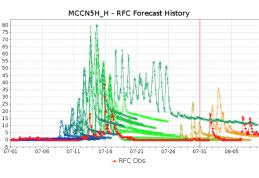
### National Water Model Medium Range and RFC 10 Day Forecast Peformance

### MOGOLLON CREEK - NR CLIFF NM

# Observations and Forecasts MCCN5H\_H - NWM and RFC Observations



	00										
	30										
	<sub>66</sub> 25										
	5 20										
	25 20 20 15				Ť	1					
	ž 15					- 1					
	10				t	- lith					
	10					ENE	Ł				
Ē.	5						<b></b>				ď
*	0		بالأراسالية		غيض	**	The same				I
	0										. 3
-	-5	-01	07-06	07		07-16		-21	07-26	07-	
	07	-01	07-06	07						07-	3.
					→- RI	C Obs	→ NWI	M Assii	milation		



NWM Forecasts (-30 day to 10 day) Thresholds								
BANK	ACTION	MINOR	MOD	MAJOR	RECORD			
0	0	0	0	0	0			

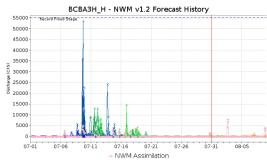
Observations (-30 day to 10 day) Thresholds							
BANK	ACTION	MINOR	MOD	MAJOR	RECORD		
0	0	0	0	0	0		

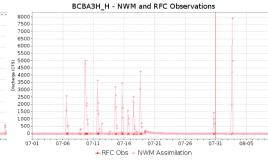
RFC Forecasts (-30 day to 10 day) Thresholds							
BANK	ACTION	MINOR	MOD	MAJOR	RECORD		
0	0	0	0	0	0		

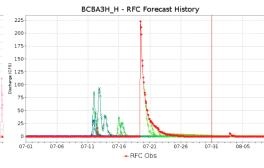
### National Water Model Medium Range and RFC 10 Day Forecast Peformance

### BURRO CK - NR BAGDAD OLD US 93 BRIDGE

### Observations and Forecasts





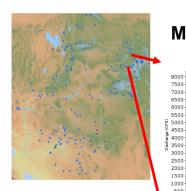


NWM Forecasts (-30 day to 10 day) Thresholds								
BANK	ACTION	MINOR	MOD	MAJOR	RECOR			
0	0	0	0	0	0			

Observations (-30 day to 10 day) Thresholds								
BANK	ACTION	MINOR	MOD	MAJOR	RECORD			
0	0	0	0	0	0			

RFC Forecasts (-30 day to 10 day) Thresholds								
BANK	ACTION	MINOR	MOD	MAJOR	RECORD			
0	0	0	0	0	0			

#### NO. FORK VIRGIN - NR SPRINGDALE May 2018 NFVU1H\_H - NWM v1.2 Forecast History Observations and Forecasts NFVU1H\_H - NWM and RFC Observations NFVU1H\_H - RFC Forecast History 60 140 55 and the department of the control of 30-25 -AND THE PARTY OF T 20 20-10-05-01 05-06 05-11 05-26 06-05 05-06 05-16 05-21 05-31 05-11 05-21 05-26 05-31 05-21 06-05 05-01 -NWM Assimilation → RFC Obs → NWM Assimilation → RFC Obs NWM Forecasts (-30 day to 10 day) Thresholds Observations (-30 day to 10 day) Thresholds RFC Forecasts (-30 day to 10 day) Thresholds BANK ACTION MINOR MOD MAJOR ACTION MINOR MOD MAJOR BANK ACTION MINOR MOD MAJOR RECOR 0 OAK CREEK - AT SEDONA Observations and Forecasts OAKA3H\_H - NWM v1.2 Forecast History OAKA3H\_H - NWM and RFC Observations OAKA3H\_H - RFC Forecast History 25 25 22 22ŷ 20-G 20 18 ÿ 18· § 15-15 12 ဋ် 12· 05-06 05-11 05-21 05-21 05-31 05-11 05-21 05-26 - NWM Assimilation → RFC Obs -- NWM Assimilation → RFC Obs NWM Forecasts (-30 day to 10 day) Thresholds RFC Forecasts (-30 day to 10 day) Thresholds Observations (-30 day to 10 day) Thresholds BANK ACTION MINOR MOD MAJOR BANK ACTION MINOR MOD MAJOR RECORD BANK ACTION MINOR MOD MAJOR 0



### **May 2018**

Minor Flooding Stage

05-06

25

05-11

05-16

05-21

0 0

NWM Assimilation

NWM Forecasts (-30 day to 10 day) Thresholds

ACTION MINOR MOD MAJOR

ACTION MINOR MOD MAJOR

12

72

05-26

05-31

06-05

Bank Full Stage

7500

7000

6500

6000

5500-

4500

4000

3500-

3000-

2500

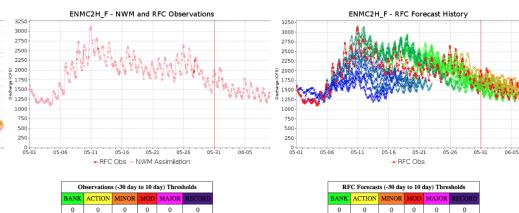
05-01

ENMC2H F - NWM v1.2 Forecast History

### National Water Model Medium Range and RFC 10 Day Forecast Peformance

### **ELK - NR MILNER**

### Observations and Forecasts

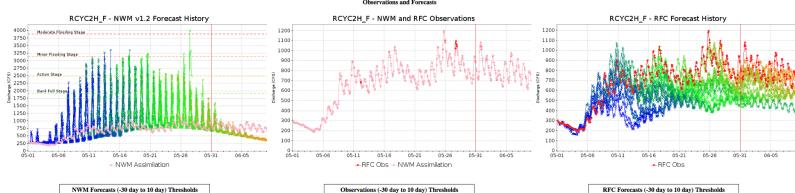


ACTION MINOR MOD MAJOR I

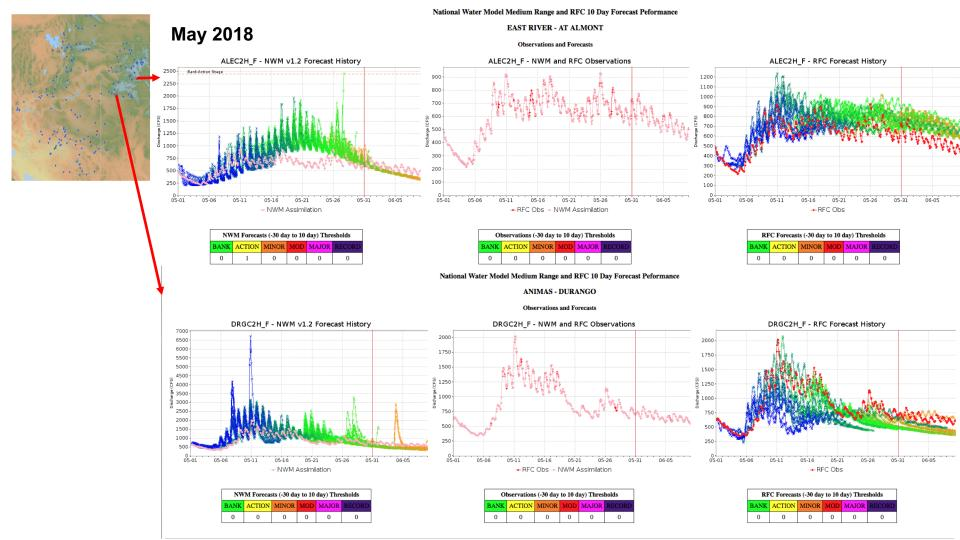
### National Water Model Medium Range and RFC 10 Day Forecast Peformance

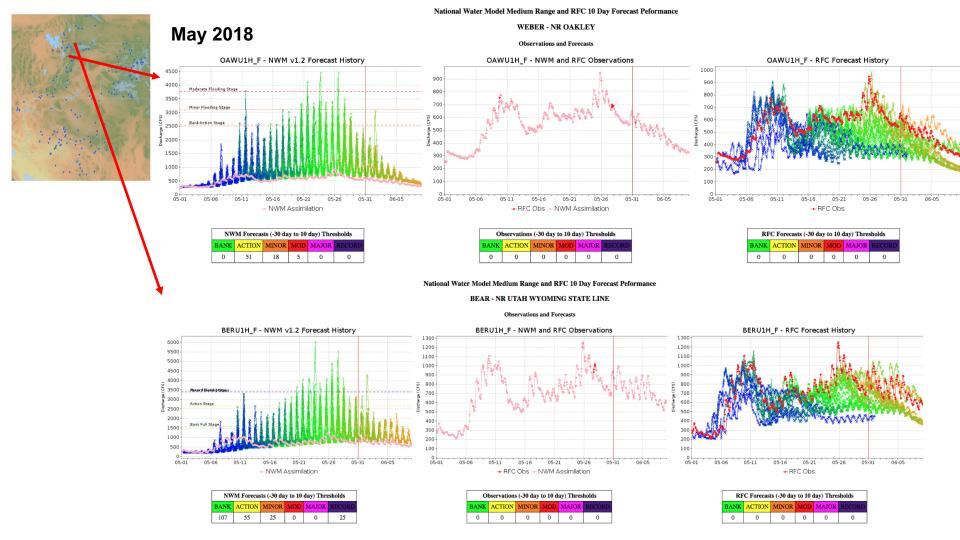
### CRYSTAL - NR REDSTONE AT AVALANCHE CREEK

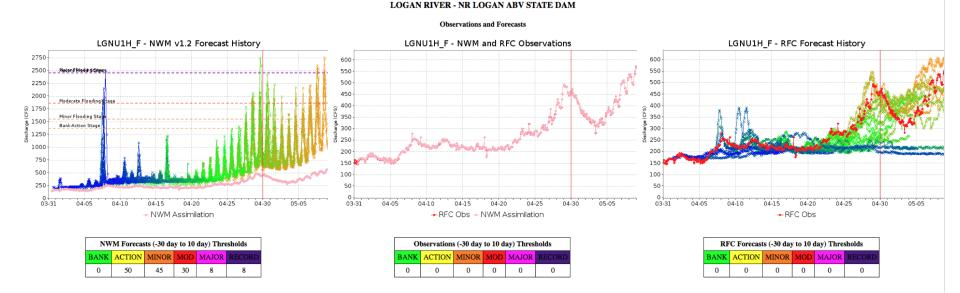
### Observations and Forecasts



BANK ACTION MINOR MOD MAJOR RECORD



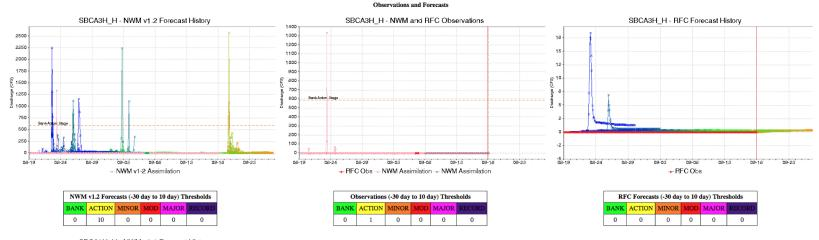


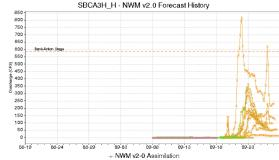


https://www.cbrfc.noaa.gov/outgoing/nwm/2018\_04/navmap.html

## Current 30 day running plots include NWM v2.0

### SABINO CREEK - NR TUCSON





NWM	v2.0 Fore	casts (-30	day to	10 day) Ti	nresholds
BANK	ACTION	MINOR	MOD	MAJOR	RECORD
0	1	0	0	0	0