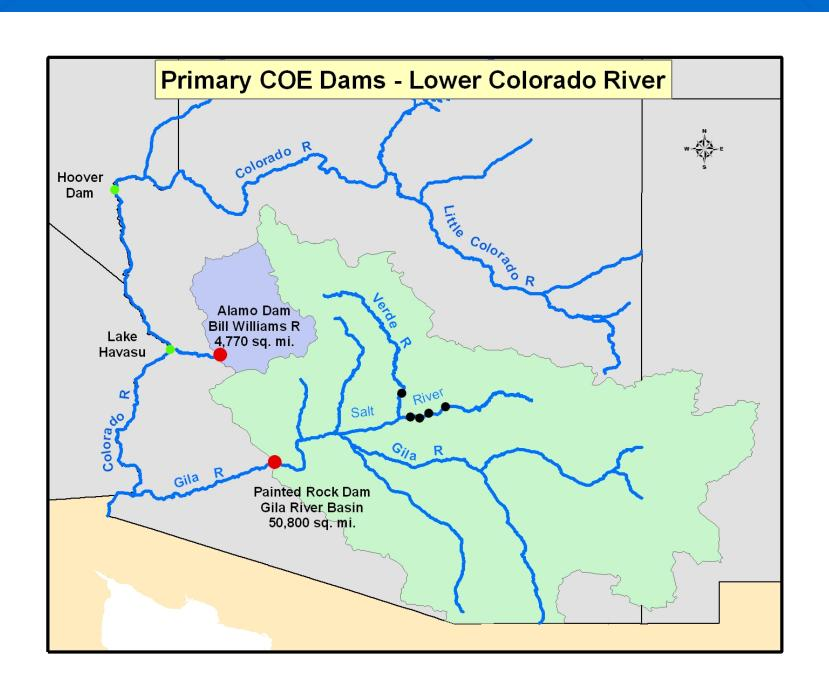
# March 2018 CRFS Meeting

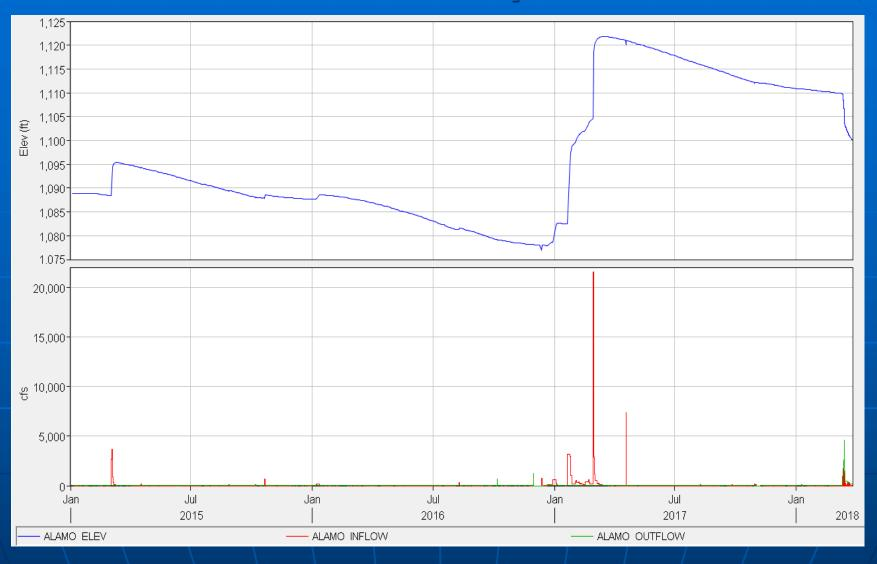


Jon Sweeten (213) 452-3532 Jon.G.Sweeten@usace.army.mil



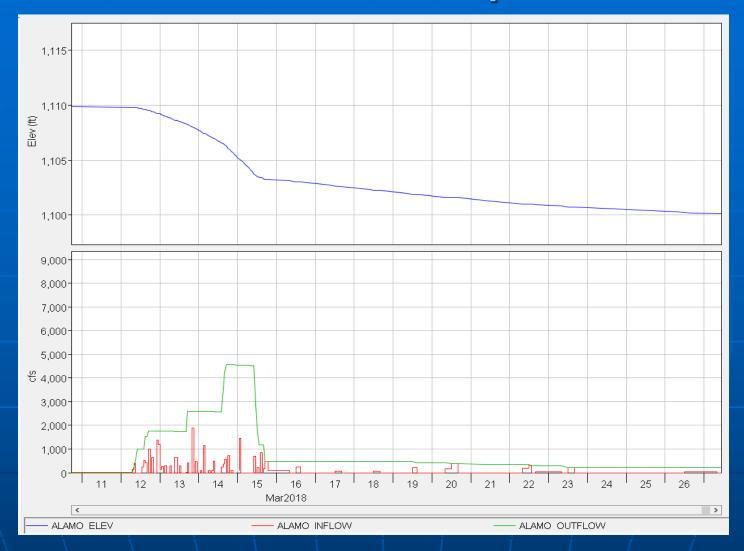


### **Alamo Dam Operation**



Prior to March 2017 inflow event WSE was lowest since 1978.

#### **Recent Alamo Dam Operation**



Recent drawdown to target elevation 1100 ft NGVD to facilitate a diveinspection of the outlet works intake sill. Maximum Q = 4,800 cfs

## Notes

On-going Maintenance Efforts at Alamo Dam Upper conduit last inspected in 1990 Structural inspection of bulkhead gate

Initiating Re-Operation Study for Alamo Dam

Corps Water Management System (CWMS) Models
Alamo Watershed & Bill Williams R – Complete, Needs Calibration
Gila River Basin – Complete, Needs Calibration

#### RFC Inflow Forecasts

Also used as input for CWMS models
Upstream of Alamo (Inflow ALMA3)
Upstream of Painted Rock Dam (Inflow PRKA3)

Painted Rock Dam - No Recent Inflow